CLEAR CREEK WELCOME CENTER INDIANA DEPARTMENT OF TRANSPORTATION

DRAWING SET #4 - RATIO DESIGN - LANDSCAPE ARCHITECTURE PLANS BID SET


PROJECT LOCATION MAP





SHFFT INDEX

SHEET	INDEX
G-001	COVER SHEET
G-002	GENERAL INFORMATION
L-201	OVERALL SITE FEATURES PLAN
L-202	SITE FEATURES PLAN
L-501	OVERALL PLANTING PLAN
L-502	PLANTING PLAN
L-503	PLANTING PLAN
L-504	PLANTING PLAN
L-505	PLANTING PLAN
L-506	PLANTING PLAN
L-507	PLANTING PLAN
L-508	PLANTING PLAN SCHEDULE
IR-100	SITE INFRASTRUCTURE & AUTOMATION
IR-101	SITE INFRASTRUCTURE & AUTOMATION
IR-102	SITE INFRASTRUCTURE & AUTOMATION
IR-103	SITE INFRASTRUCTURE & AUTOMATION
IR-104	IRRIGATION DETAILS
L-511	SOILS PLACEMENT PLAN
L-512	SOILS PLACEMENT PLAN
L-513	SOILS PLACEMENT PLAN
L-601	SITE ENLARGEMENT PLAN
L-602	SITE ENLARGEMENT PLAN
L-603	PAVING PLAN
L-604	PAVING PLAN
L-605	PAVING PLAN
L-701	SITE DETAILS
L-702	SITE DETAILS
L-703	SITE DETAILS
L-704	SITE DETAILS
L-705	SITE DETAILS
L-710	SITE DETAILS
S1-1	STRUCTURAL DETAILS FOR SHADE STRUCTURAL DETAILS
S1-2	STRUCTURAL DETAILS FOR SHADE STRUCTURAL DETAILS









REST AREA
INDIANA



DEPARTMENT OF ADMINISTRATION
UBLIC WORKS DIVISION
OOM W467, INDIANA GOVERNMENT CENTER SOUTH
402 WEST WASHINGTON STREET
INDIANAPOLIS, INDIANA 46204

ect Number:

84003001-22-058-C1
uisition Number:

REST AREA

Designer: Drawing Date: 2023/02/23

Drafter: Drawing Scale:

DAPW Approval:

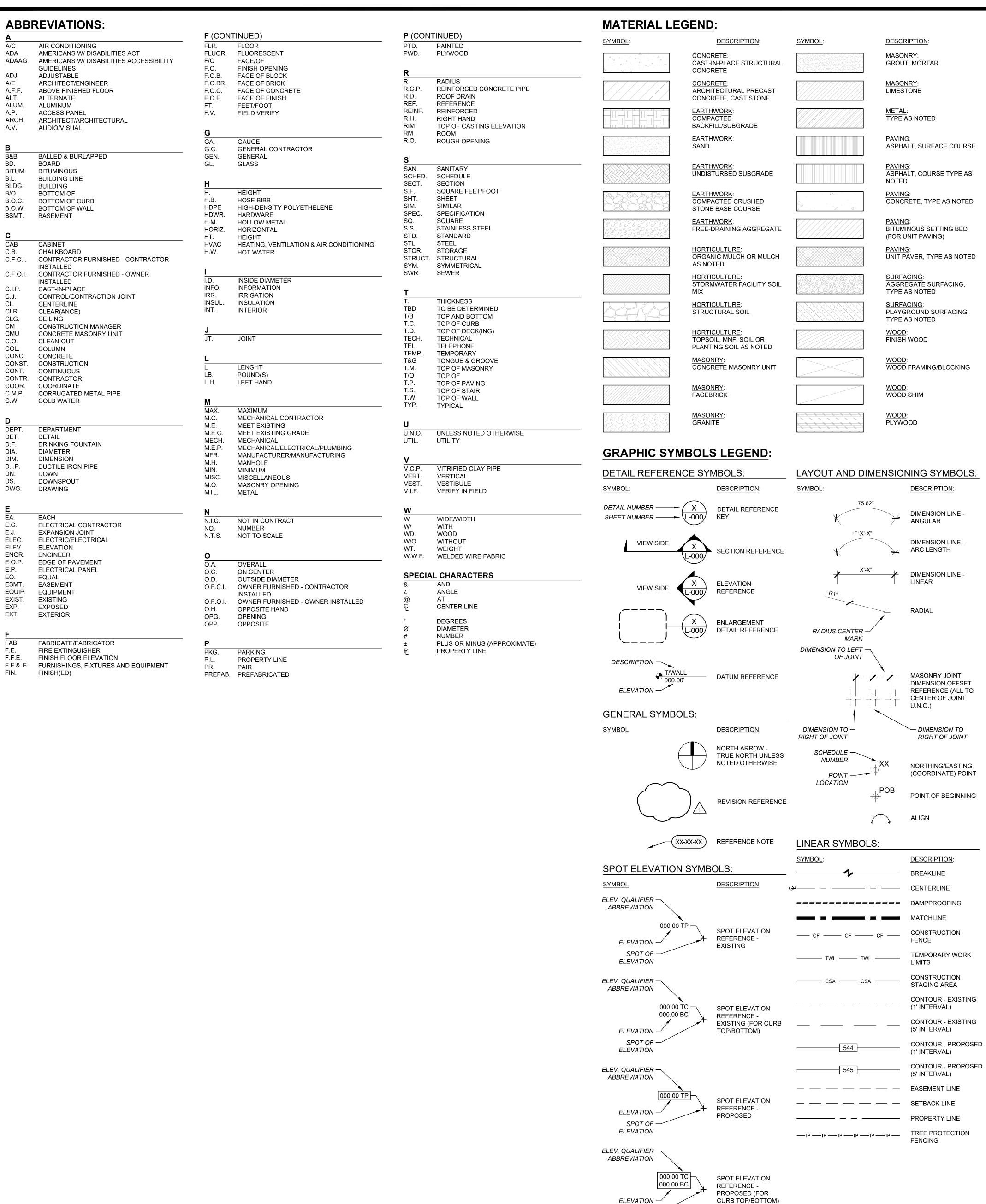
Client Approval:

Reference Number:
Building Reference:

Sheet Name:
COVER SHEET

Drawing Number:

G-001



GENERAL LANDSCAPE ARCHITECTURAL NOTES:

- 1. THESE GENERAL NOTES APPLY TO LANDSCAPE ARCHITECTURAL DRAWINGS (L-SERIES).
- 2. COORDINATE ALL WORK WITH OTHER DESIGN DISCIPLINES.
- 3. REFER TO LEGENDS ON L-002 FOR ALL TYPICAL LANDSCAPE ARCHITECTURE-RELATED GRAPHIC SYMBOLS, MATERIALS AND ABBREVIATIONS. GRAPHIC REPRESENTATIONS ARE APPLICABLE UNLESS SPECIALLY LABELED OR REPRESENTED DIFFERENTLY ON THE DRAWINGS.
- 2. MATCH GRAPHIC REPRESENTATION SHOWN ON THE DRAWINGS UNLESS NOTED/DIMENSIONED OTHERWISE.
- 3. WORK SHOWN ON THE DRAWINGS SHALL BE BASE BID UNLESS SPECIFICALLY NOTED TO BE BY ALTERNATE BID.
- 4. ALL WORK SHALL COMPLY WITH FEDERAL, STATE AND LOCAL REGULATIONS.
- 5. PARTICIPATE IN ALL INDICATED PRE-INSTALLATION CONFERENCES, ACCORDING TO THE PROJECT
- SPECIFICATIONS, PRIOR TO COMMENCEMENT OF EACH RESPECTIVE SCOPE-OF-WORK. REFER TO THE TECHNICAL SPECIFICATIONS AND DRAWINGS FOR ADDITIONAL INFORMATION. SITE WORK SHALL NOT BEGIN UNTIL EROSION CONTROL AND TREE PROTECTION MEASURES AND
- CONSTRUCTION FENCING HAVE BEEN IMPLEMENTED AND APPROVED BY LANDSCAPE ARCHITECT. PROTECT EXISTING STORM DRAIN INLETS, DRAINAGE SWALES, STREAMS AND WATER IMPOUNDMENTS FROM SEDIMENT AND POLLUTANTS RESULTING FROM CONSTRUCTION OPERATIONS. REFER TO SITE PREPARATION PLANS AND EROSION CONTROL PLANS/STORMWATER POLLUTION PREVENTION PLANS (SWPPP) FOR ADDITIONAL
- MAINTENANCE OF TRAFFIC: PROVIDE TEMPORARY TRAFFIC CONTROL, SIGNAGE, BARRICADES, BARRIERS, ETC., TO COMPLY WITH ALL APPLICABLE LOCAL STANDARDS. REFER TO CIVIL DRAWINGS FOR ADDITIONAL MAINTENANCE OF TRAFFIC REQUIREMENTS AND COORDINATE AS REQUIRED.

8. <u>SITE SURVEY AND EXISTING CONDITIONS</u>:

- 8.1. SITE SURVEY INFORMATION IS PROVIDED BY OWNER FOR REFERENCE ONLY AND WAS NOT PREPARED BY THE LANDSCAPE ARCHITECT. INFORMATION CONTAINED THEREIN IS THE SOLE RESPONSIBILITY OF THE SURVEYOR AND IS THEREFORE EXPRESSLY EXCLUDED FROM CERTIFICATION BY THE LANDSCAPE ARCHITECT.
- 8.2. EXISTING UNDERGROUND UTILITIES ARE SHOWN IN APPROXIMATE LOCATIONS BASED UPON INFORMATION AVAILABLE AT THE TIME OF SURVEY FIELD WORK. CONTRACTOR IS RESPONSIBLE FOR DETERMINING EXACT LOCATIONS OF ALL EXISTING UNDERGROUND UTILITIES AND REPAIRING OR REPLACING DAMAGE DONE TO THEM DURING THE COURSE OF EXPLORATION, LOCATION AND CONSTRUCTION. TO HAVE EXISTING UNDERGROUND UTILITIES LOCATED AND IDENTIFIED, CONTACT INDIANA 811 (WWW.INDIANA811.ORG) AT 1-800-382-5544.
- 8.3. PROTECT EXISTING SURFACES TO REMAIN THAT ARE NOT INCLUDED IN SCOPE-OF-WORK BUT THAT ARE WITHIN AREAS OF CONSTRUCTION ACTIVITY.
- 8.4. PROTECT VALVES, MANHOLES, UTILITY BOXES AND SIMILAR STRUCTURES NOT DESIGNATED FOR REMOVAL, AND ADJUST TO NEW FINISH ELEVATIONS CONSISTENT WITH PROPOSED GRADING WHETHER OR NOT NEW RIM ELEVATIONS ARE INDICATED.
- 8.5. DO NOT INTERRUPT EXISTING UTILITIES SERVING FACILITIES OCCUPIED OR USED BY OWNER OR OTHERS WITHOUT PRIOR APPROVAL FROM OWNER.
- 8.6. PATCH, REPAIR AND RESTORE EXISTING FINISHES, SURFACES, PAVEMENT, CURBS AND IMPROVEMENTS DAMAGED OR DISTURBED BY CONSTRUCTION TO "AS NEW CONDITION" AFTER WORK IS COMPLETE, AND AS REQUIRED TO MATCH SURROUNDING MATERIALS OR TO PROVIDE APPROPRIATE SUBSTRATE PRIOR TO INSTALLING NEW FINISHES. AREAS NOTED TO BE PATCHED OR REPAIRED ON THE DRAWINGS ARE GIVEN FOR REFERENCE AND SHALL NOT BE INTERPRETED TO LIMIT THE SCOPE OF WORK.
- 8.7. [IRRIGATION SYSTEMS: CONTRACTOR IS RESPONSIBLE FOR REPAIR OR REPLACEMENT OF IRRIGATION LINES, BOXES AND EQUIPMENT DAMAGED OR DEMOLISHED DURING CONSTRUCTION. REFER TO IRRIGATION PLANS FOR ADDITIONAL INFORMATION AND COORDINATE AS REQUIRED.
- 8.8. IF EXISTING ACTIVE FIELD DRAINAGE SYSTEMS ARE ENCOUNTERED DURING CONSTRUCTION, NOTIFY LANDSCAPE ARCHITECT IMMEDIATELY.
- 8.9. REPAIR EXISTING LAWN AND PLANTING AREAS THAT ARE TO REMAIN BUT ARE DISTURBED BY CONSTRUCTION TO ORIGINAL OR BETTER CONDITIONS AFTER WORK IS COMPLETED. PROVIDE ADDITIONAL TOPSOIL TO RESTORE GRADE ELEVATIONS TO EXISTING, AND SEED AS REQUIRED.
- 8.10. ALL DISTURBED AREAS SHALL BE SEEDED UNLESS OTHERWISE NOTED AS SOD OR PLANTING AREA

9. <u>SITE PREPARATION:</u>


- 9.1. CONTRACTOR IS RESPONSIBLE FOR COSTS ASSOCIATED WITH DISCONNECTING, REMOVING OR RELOCATING EXISTING UTILITIES, CONNECTING TO EXISTING UTILITIES AND COORDINATION AND INSTALLATION ASSOCIATED WITH NEW UTILITIES. REFER TO CIVIL AND MEP DRAWINGS FOR ADDITIONAL INFORMATION AND COORDINATE AS REQUIRED.
- 9.2. REMOVE EXISTING STRUCTURES, IMPROVEMENTS, TREES, PLANTING MATERIAL, FENCING, ETC. WITHIN WORK LIMITS ACCORDING TO THE SITE REMOVALS DOCUMENT(S) AND PROPERLY DISPOSE OF OFF SITE, UNLESS DIRECTED OTHERWISE. BURNING ON SITE IS PROHIBITED. REFER TO CIVIL DRAWINGS FOR ADDITIONAL INFORMATION AND COORDINATE AS REQUIRED.
- 9.3. PEDESTRIAN TRAFFIC IS ALLOWED IN/THROUGH TREE PROTECTION ZONES. CONSTRUCTION TRAFFIC. MATERIAL STORAGE AND PARKING ARE EXPRESSLY FORBIDDEN IN TREE PROTECTION ZONES. CONTRACTOR MAY BE LIABLE FOR COSTS ASSOCIATED WITH LOST VALUE OF EXISTING TREES.


10. SITE LAYOUT:

- 10.1. DO NOT SCALE DRAWINGS FOR FIELD LAYOUT. REFER DIMENSION AND LAYOUT QUESTIONS TO LANDSCAPE ARCHITECT FOR INTERPRETATION.
- 10.2. THE LANDSCAPE ARCHITECT'S ELECTRONIC DESIGN DATA FILE(S) MAY BE MADE AVAILABLE TO THE SUCCESSFUL BIDDER(S) FOR LAYOUT PURPOSES UPON REQUEST AND RECEIPT OF A SIGNED "WAIVER OF CLAIMS FOR USE OF ELECTRONIC DATA" FORM.
- 10.3. ALL DIMENSIONS ARE PARALLEL OR PERPENDICULAR TO SURVEY BASE LINES, PROPERTY LINES OR BUILDING LINES UNLESS NOTED OTHERWISE. DIMENSIONS GIVEN ARE NOT EXACT AND ARE ONLY TO AID THE CONTRACTOR.
- 10.4. CONTRACTOR SHALL VERIFY ALL VERTICAL AND HORIZONTAL DIMENSIONS AND FIELD CONDITIONS PRIOR TO STARTING WORK, AND IS RESPONSIBLE FOR ALL FIELD DIMENSIONS. IF ANY DISCREPANCIES ARE FOUND BETWEEN CONTRACT DOCUMENTS AND ACTUAL FIELD DIMENSIONS OR CONDITIONS, NOTIFY LANDSCAPE ARCHITECT IMMEDIATELY.
- 10.5. ALL RADII ARE TO EDGE-OF-PAVEMENT OR FACE-OF-CURB UNLESS NOTED OTHERWISE. ALL RADII ARE 5'-0" UNLESS NOTED OTHERWISE.
- 11. GRADING AND DRAINAGE: PROVIDE POSITIVE SURFACE DRAINAGE ON ALL SURFACES, WITHOUT PONDING, DURING CONSTRUCTION AND FOLLOWING COMPLETION. TEST FOR AND CORRECT ANY PONDING CONDITIONS. PROVIDE SMOOTH TRANSITIONS BETWEEN NEW AREAS AND EXISTING FEATURES.

12. EXCAVATION:

- 12.1. TAKE PARTICULAR CARE WHEN EXCAVATING NEAR AND AROUND EXISTING UTILITY LINES AND EQUIPMENT SO AS NOT TO CAUSE DAMAGE. VERIFY COVER REQUIREMENTS WITH APPLICABLE UTILITY COMPANY. WHEN EXCAVATING AROUND OR OVER EXISTING UTILITIES, NOTIFY UTILITY COMPANY SO THAT REPRESENTATIVE MAY BE PRESENT TO OBSERVE AND INSTRUCT DURING WORK.
- 12.2. TAKE PARTICULAR CARE WHEN EXCAVATING AROUND EXISTING TREES AND PLANTING MATERIALS SO AS NOT TO DISTURB OR DAMAGE EXISTING ROOT SYSTEMS.











NO REA



Revisions:

84003001-22-058-C

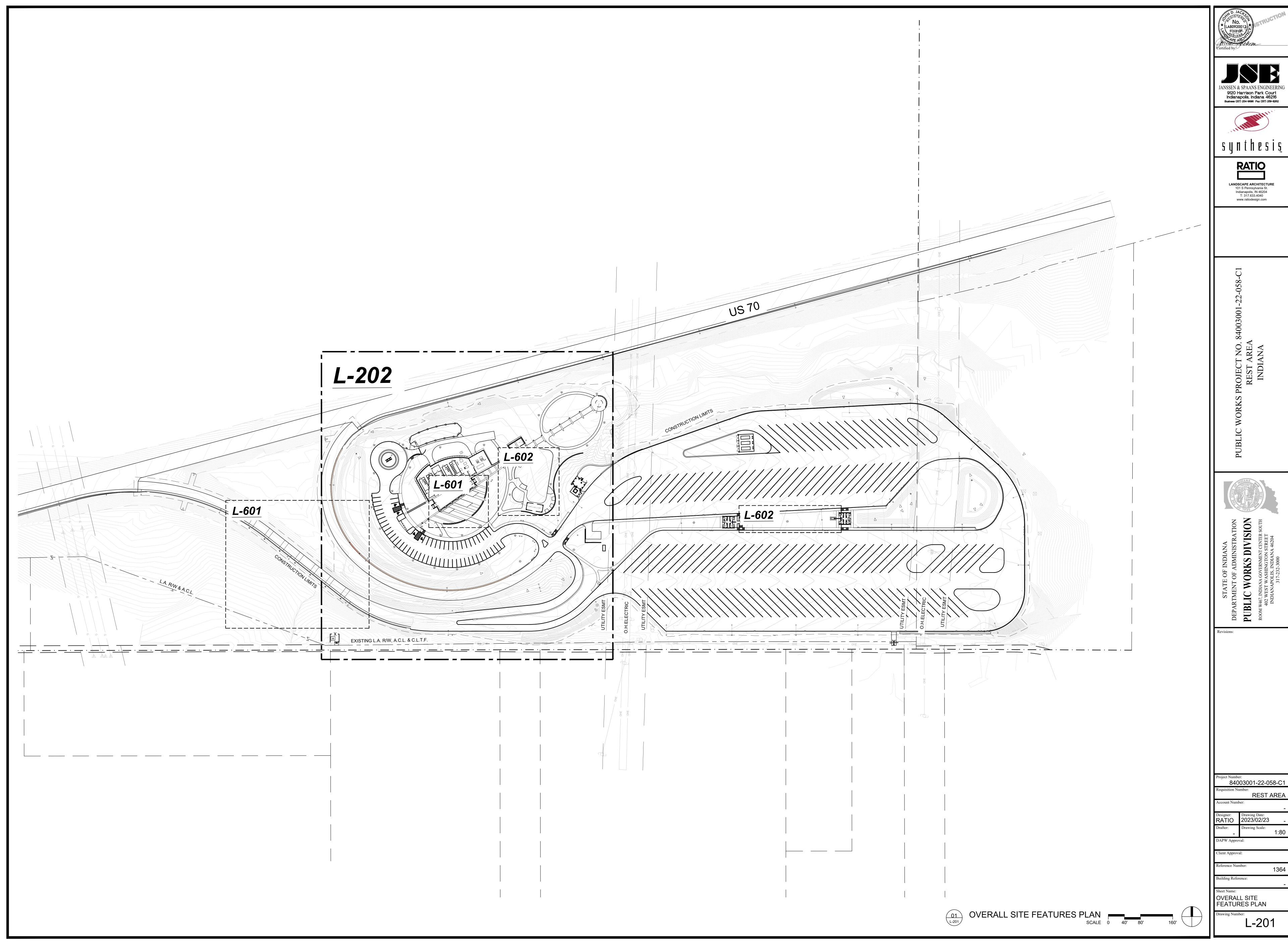
REST AREA RATIO 2023/02/23

DAPW Approval:

uilding Reference:

GENERAL NOTES

G-002



GENERAL NOTES | SITE FEATURES PLANS:

- 1. DO NOT SCALE DRAWINGS FOR FIELD LAYOUT.
- 2. COORDINATE ALL WORK WITH OTHER DESIGN DISCIPLINES.
- 3. EXISTING AND PROPOSED UTILITIES THAT ARE SHOWN ARE FOR REFERENCE ONLY. REFER TO THE SITE SURVEY FOR EXISTING UTILITIES AND VERIFY ALL IN THE FIELD. REFER TO THE SITE ELECTRICAL PLAN FOR PROPOSED SITE LIGHTING AND POWER DISTRIBUTION EQUIPMENT. REFER TO CIVIL DRAWINGS FOR ALL OTHER PROPOSED
- 4. REFERENCE NOTES SCHEDULE MAY APPEAR ON MULTIPLE SHEETS. NOT ALL REFERENCE NOTES APPEAR ON
- 5. REFER TO A2/L-701 FOR CONCRETE PAVING JOINT DETAILS.
- 5.1. 'IJ' DENOTES ISOLATION JOINT.
- 5.2. 'CJ-A' DENOTES CONTRACTION JOINT 'A'.
- 6. ALL CONCRETE PAVING JOINTS SHALL BE CONTRACTION JOINT 'A' UNLESS INDICATED OTHERWISE.
- 7. ALL ISOLATION AND CONCRETE JOINTS FOR CONCRETE CURBS SHALL ALIGN WITH RESPECTIVE ISOLATION AND CONTRACTION JOINT SPACING OF ADJACENT CONCRETE PAVEMENTS AND SIDEWALKS.
- 8. THE LANDSCAPE ARCHITECT'S ELECTRONIC DESIGN DATA FILE(S) MAY BE MADE AVAILABLE TO THE SUCCESSFUL BIDDER(S) FOR LAYOUT PURPOSES UPON REQUEST AND RECEIPT OF A SIGNED "WAIVER OF CLAIMS FOR USE OF ELECTRONIC DATA" FORM.

	CAST-IN-PLACE CONCRETE	
CODE	DESCRIPTION	DETAIL
03-30-02	CONCRETE PIT WALL AND CATCH FENCE, REF: CIVIL PLANS	3217112
	PRECAST ARCHITECTURAL CONCRETE	
CODE	DESCRIPTION	DETAIL
03-45-01	PRECAST CONCRETE SEAT WALL (01)	A1/L-70
03-45-03	PRECAST CONCRETE SEAT WALL (03)	C1/L-70
03-45-04	PRECAST CONCRETE SEAT WALL (04)	E2/L-70
	SIGNAGE	
CODE	DESCRIPTION	DETAIL
10-14-01	PIT WALL PAINTED GRAPHICS, REF: CIVIL PLANS FOR CONCRETE WALL	E4/L-702
	FLAGPOLES	
10-75-01	DESCRIPTION FLAGPOLE, 25'H, ALUMINUM TAPERED IN-GROUND	DETAIL A1/L-70
10-73-01	TEACH CEE, 23 11, AEGMINOW TAI EIXED IN-CITCOND	AI/L-70
	SCULPTURES	
CODE	DESCRIPTION	DETAIL
12-14-01	PYLON STRUCTURE AND INSTALLATION, BY OTHERS	
12-14-02	BORG-WARNER TROPHY SCULPTURE AND INSTALLATION, BY OTHERS	
12-14-03	WINNERS WALK INTERPRETIVE SIGNAGE AND INSTALLATION, BY OTHERS	E6/L-702
12-14-05	WAYFINDING SIGN	C1/L-70
	CITE ELIDNICUINOS	
CODE	SITE FURNISHINGS DESCRIPTION	DETAIL
CODE	PICNIC TABLE, 'HOPPER AA' W/ FLOOR FASTENERS BY EXTREMIS, 240 CM LENGTH,	שוAIL
12-93-03	POWDER COATED ALUMINUM, COLOR TBD, SURFACE MOUNTED (REFER TO MFR.	
	GUIDELINES) DOG WASTE STATION W/ BAG DISPENSER AND VENTED RECEPTACLE, REFER TO	
12-93-06	MFR. GUIDELINES FOR INSTALLATION	
40.02.00	`SLTNO-230S` TONYO LITTER RECEPTACLE BY FORMS+SURFACES, 60-GALLON	
12-93-09	CAPACITY, W/ RAIN HAT, SILVER TEXTURE FINISH, `WARP` PERFORATION PATTERN, SURFACE MOUNTED	
12-93-11	`LIGHT COLUMN BOLLARD` (LBLCB-504-N) BY FORMS+SURFACES, NON-ILLUMINATED,	A4/L-70
	SURFACE MOUNT W/ REMOVABLE BASE, STANDARD STAINLESS STEEL FINISH `440SM` HI-LO ADA OUTDOOR FOUNTAIN W/ PET FOUNTAIN BY MOST DEPENDABLE	
12-93-12	FOUNTAINS, FREEZE RESISTANT OPTION, CHROME FINISH	C7/L-70
	ACCESSIBLE PICNIC TABLE, 'HOPPER COMBO AA' (SINGLE BENCH) W/ FLOOR	
12-93-14	FASTENERS BY EXTREMIS, 240 CM LENGTH, POWDER COATED ALUMINUM, COLOR TBD, SURFACE MOUNTED (REFER TO MFR. GUIDELINES)	
	FABRICATED ENGINEERED STRUCTURES	
CODE	DESCRIPTION	DETAIL
13-34-02	STEEL SHADE STRUCTURE, INSTALLED ON SEAT WALL	A1/L-70
	EXTERIOR LIGHTING	
CODE	DESCRIPTION LIGHT DOLE, REE, ELEC DIVIGS	DETAIL 70
26-56-01 26-56-03	LIGHT POLE, REF: ELEC DWGS HANDHOLE COVER, REF: ELEC DWGS	D7/L-70
20-30-03	TIMBRIOLE GOVER, REF. ELEO BWGG	
	CURBS, GUTTERS, SIDEWALKS, AND DRIVEWAYS	
CODE	DESCRIPTION	DETAIL
32-16-02	CONCRETE CURB, 12"W	E2/L-70
	FENCES AND GATES	
CODE	DESCRIPTION WELDED WIRE FENCE, OMEGA ARCHITECTURAL PANELS BY OMEGA II FENCE	DETAIL
32-31-02	SYSTEMS, 6'H	A6/L-70
32-31-05	WELDED WIRE GATE, OMEGA ARCHITECTURAL DOUBLE SWING GATE BY OMEGA II	C6/L-70
	FENCE SYSTEMS, 6'H WELDED WIRE GATE, OMEGA ARCHITECTURAL SINGLE SWING GATE BY OMEGA II	
32-31-06	FENCE SYSTEMS, 6'H	D6/L-70
	WATER UTILITY DISTRIBUTION PIPING	
CODE	DESCRIPTION STORMWATER STRUCTURE REF. CIVIL DWGS	DETAIL
33-11-01	STORMWATER STRUCTURE, REF: CIVIL DWGS	
	RIGID PAVING	
SYMBOL	DESCRIPTION	DETAIL
A	CONCRETE PAVING, STANDARD, LIGHT DUTY	A1/L-70
	DECORATIVE STAMPED CONRETE BAND, FORMLINER BY FITZGERALD MODEL: `16947	
	/ 8" USED BRICK`	
	UNIT PAVING	
SYMBOL	DESCRIPTION	DETAIL
	CAST CONCRETE PAVERS, BITUMINOUS SETTING BED	A5/L-70
	BRICK PAVERS, BITUMINOUS SETTING BED	A5/L-70
	AGGREGATE SURFACING	
SYMBOL	DESCRIPTION	DETAIL
	DECORATIVE GRAVEL, DARK GRAY, SIZED 1-1/4" TO 3/8"	D4/L-70
	ATULETIO AND DECDEATION OF CONTRACTOR	
0) # == :	ATHLETIC AND RECREATIONAL SURFACING	
SYMBOL	DESCRIPTION	DETAIL
A La		, ,
	PLAYGROUND PROTECTIVE SURFACING, POURED-IN-PLACE RUBBER DOG PARK SURFACING, ENGINEERED WOOD FIBER	A7/L-70

DOG PARK SURFACING, ENGINEERED WOOD FIBER











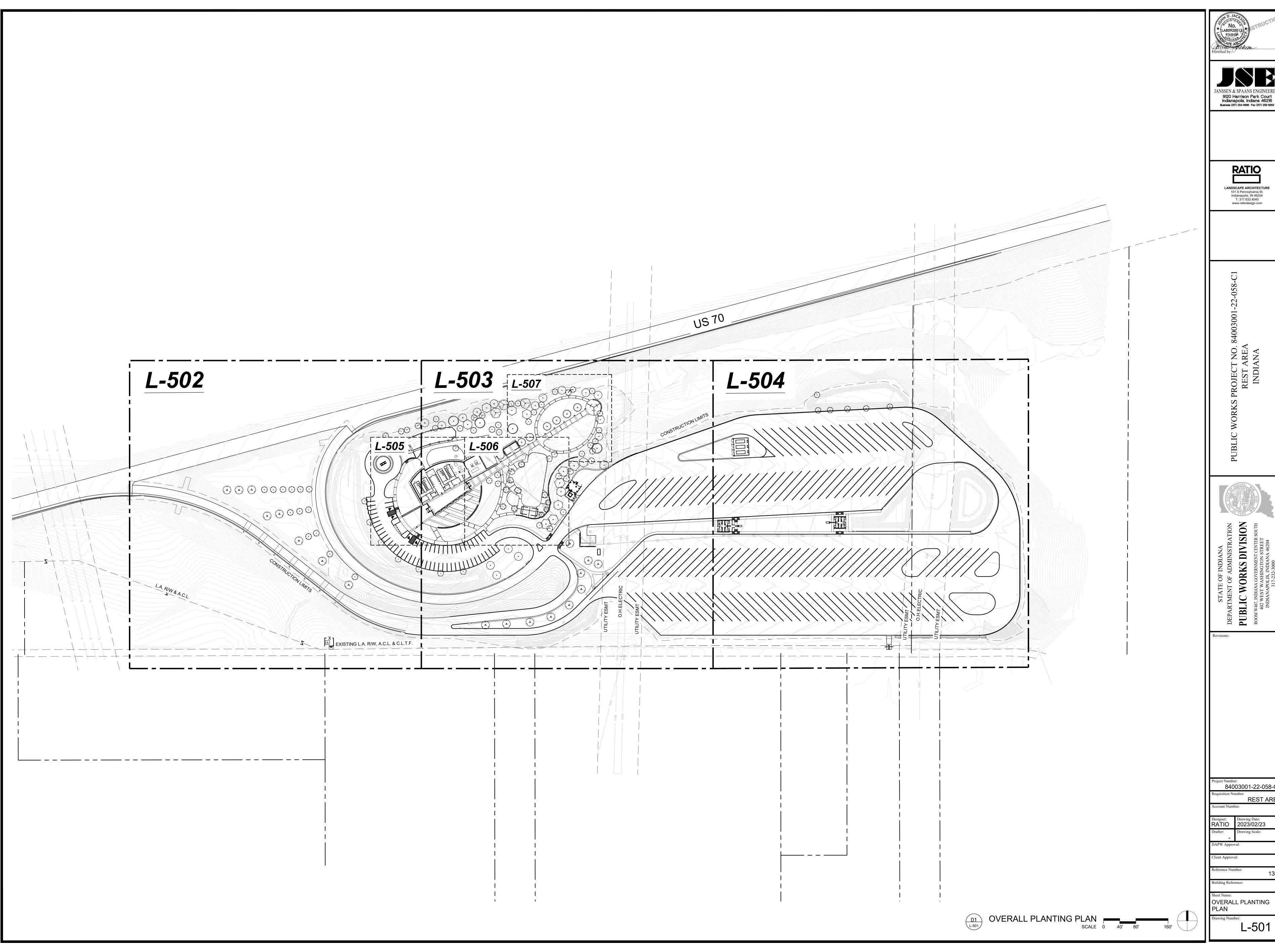
101 S Pennsylvania St. Indianapolis, IN 46204 T: 317.633.4040 www.ratiodesign.com



84003001-22-058-C1

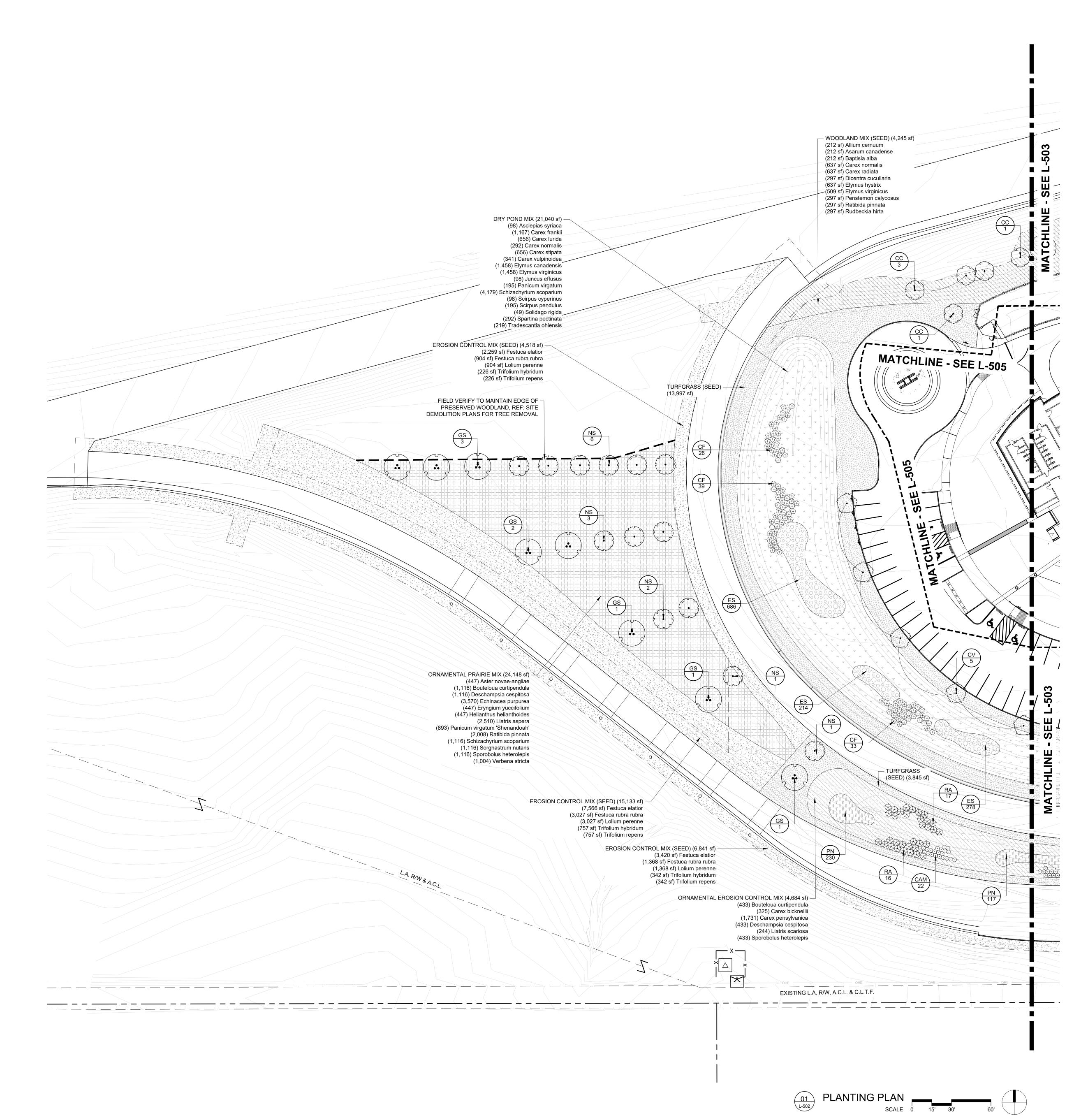
Designer: Drawing Date: 2023/02/23 DAPW Approval:

SITE FEATURES PLAN



JANSSEN & SPAANS ENGINEERING 9120 Harrison Park Court Indianapolis, Indiana 46216 Business (317) 254-9686 Fax (317) 259-8262

roject Number: 84003001-22-058-C1



- 1. WORK SHOWN ON THE DRAWINGS SHALL BE BASE BID UNLESS SPECIFICALLY NOTED TO BE BY ALTERNATE BID.
- 2. COORDINATE WORK WITH OTHER DESIGN DISCIPLINES.
- 3. PARTICIPATE IN THE PRE-INSTALLATION CONFERENCE FOR THE PLANTING SCOPE OF WORK, ACCORDING TO THE PROJECT SPECIFICATIONS, PRIOR TO COMMENCEMENT.
- 4. MATCH GRAPHIC REPRESENTATION SHOWN UNLESS NOTED OR DIMENSIONED OTHERWISE.
- 5. EXISTING AND PROPOSED UTILITIES THAT ARE SHOWN ARE FOR REFERENCE ONLY. REFER TO THE SITE SURVEY FOR EXISTING UTILITIES AND VERIFY IN THE FIELD. REFER TO THE SITE ELECTRICAL PLAN FOR PROPOSED LIGHTING AND OUTLETS.
- 6. COMMENCEMENT OF PLANTING SCOPE CONSTITUTES ACCEPTANCE OF SITE CONDITIONS. ENSURE THAT NECESSARY AND SPECIFIED PLANTING CONDITIONS HAVE BEEN ACHIEVED PRIOR TO PLANTING AND LAWN INSTALLATION, INCLUDING POSITIVE DRAINAGE AND INFILTRATION OF PRECIPITATION AND IRRIGATION.
- 7. FOR DISTURBED AREAS WITHIN OR IMMEDIATELY ADJACENT TO RIGHT-OF-WAY, INSTALL SPECIFIED TURFGRASS SEED AT DISTURBED AREAS NOT OTHERWISE IDENTIFIED FOR PLANT MATERIAL. IF DISTURBED AREA WAS PREVIOUSLY A PLANTED AREA, RESTORE BY FINISH GRADING AND INSTALLING 2" DEPTH ORGANIC MULCH FOR DISTURBED AREA.
- 8. INSTALL SPECIFIED TURFGRASS SEED AT DISTURBED AREAS NOT OTHERWISE IDENTIFIED FOR PLANT MATERIAL.
- 9. PROVIDE 2" ORGANIC MULCH AT ALL PLANTING AREAS.
- 10. PROPOSED TREES SHALL BE INSTALLED PER L-710/A1 UNLESS OTHERWISE INDICATED ON PLANS.
- 11. PROPOSED SHRUBS SHALL BE INSTALLED PER L-710/A2 UNLESS OTHERWISE INDICATED ON PLANS.
- 12. PROPOSED CONTAINER GROUNDCOVERS, GRASSES AND PERENNIALS SHALL BE INSTALLED PER L-710/A6 UNLESS OTHERWISE INDICATED ON PLANS.
- 13. PROPOSED PLUG GROUNDCOVERS, GRASSES AND PERENNIALS SHALL BE INSTALLED PER L-710/A5 UNLESS OTHERWISE INDICATED ON PLANS.
- 14. FOR AREAS WHERE PROPOSED LAWN AND PLANTINGS MEET, 'SPADE EDGE' SHALL BE INSTALLED PER L-710/B5 UNLESS OTHERWISE INDICATED ON PLANS.
- 15. INTERPLANT BULBS BETWEEN CONTAINER STOCK. CONFIRM FINAL BULB LAYOUT WITH LANDSCAPE ARCHITECT PRIOR TO INSTALLATION.

PLANT SCHEDULE L-502 TREES								
cc cv		Cercis canadensis Eastern Redbud	2" Cal.					
		Chionanthus virginicus White Fringetree	2" Cal.					
••	GS	Gleditsia triacanthos inermis 'Skyline' Skyline Honey Locust	4" Cal.					
	NS	Nyssa sylvatica Tupelo	3" Cal.					
SHRUBS CODI		BOTANICAL / COMMON NAME	SIZE	REMARKS				
· ·	CAM	Ceanothus americanus New Jersey Tea	24", 5 Gal	36" o.c.				
⊕	CF	Cornus stolonifera 'Flaviramea' Yellow Twig Dogwood	36", 5 Gal.	48" o.c.				
₩ RA		Rhus aromatica 'Gro-Low' Gro-Low Fragrant Sumac	12", 3 Gal.	60" o.c.				
GRAMINOIDS	CODE	BOTANICAL / COMMON NAME	SIZE	REMARKS				
		Panicum virgatum 'Northwind' Northwind Switch Grass	1 Gal.	18" o.c.				
PERENNIAL	CODE	BOTANICAL / COMMON NAME	SIZE	REMARKS				
	ES	Eupatorium purpureum Joe Pye Weed	1 Gal.	18" o.c.				

PLANT MIX SCHEDULE L-502

ORNAMENTAL PRAIRIE MIX			
OVERSEED W/ MIX OF 40% AVENA SATIVA, 40%			
ELYMUS VIRGINICUS, 20% TRIFOLIUM HYBRIDUM (560			
OZ. PURE LIVE SEEDS PER ACRE)			
Aster novae-angliae / New England Aster	Plug	4% @ 18" oc	
Bouteloua curtipendula / Side Oats Grama	Plug	10% @ 18" oc	
Deschampsia cespitosa / Tufted Hair Grass	Plug	10% @ 18" oc	
Echinacea purpurea / Coneflower	Plug	8% @ 9" oc	
Eryngium yuccifolium / Rattlesnake Master	Plug	4% @ 18" oc	
Helianthus helianthoides / Ox-eye Sunflower	Plug	4% @ 18" oc	
Liatris aspera / Rough Blazing Star	Plug	10% @ 12" oc	
Panicum virgatum 'Shenandoah' / Shenandoah Switch Grass	Plug	8% @ 18" oc	
Ratibida pinnata / Yellow Coneflower	Plug	8% @ 12" oc	
Schizachyrium scoparium / Little Bluestem	Plug	10% @ 18" oc	
Sorghastrum nutans / Indian Grass	Plug	10% @ 18" oc	
Sporobolus heterolepis / Prairie Dropseed	Plug	10% @ 18" oc	
Months and a state of a Libba and Manuscia.	DI	40/ 0 40"	

		7.1	
//	-11-	.//	

EROSION CONTROL MIX (SEED)		
Festuca elatior / Tall Fescue	N/A	509
Festuca rubra rubra / Creeping Red Fescue	N/A	209
Lolium perenne / Perennial Ryegrass	N/A	209
Trifolium hybridum / Alsike Clover	N/A	5%
Trifolium repens / White Clover	N/A	5%
WOODLAND MIX (SEED)		
Allium cernuum / Nodding Onion	N/A	5%
Asarum canadense / Wild Ginger	N/A	5%
Baptisia alba / White Wild Indigo	N/A	5%
Carex normalis / Greater Straw Sedge	N/A	159
Carex radiata / Eastern Star Sedge	N/A	159
Dicentra cucullaria / Dutchmen's Breeches	N/A	7%

Verbena stricta / Hoary Vervain



N/A 7% N/A 15% N/A 12% N/A 7% N/A 7% Elymus hystrix / Bottlebrush Grass Elymus virginicus / Virginia Wild Rye Penstemon calycosus / Calico Beardtongue Ratibida pinnata / Yellow Coneflower Rudbeckia hirta / Black-eyed Susan



Tall Fescue (RTF)

TURFGRASS (SEED)

Panicum virgatum / Switch Grass

Scirpus cyperinus / Wool Grass

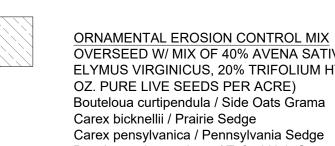
Scirpus pendulus / Nodding Bulrush

Spartina pectinata / Prairie Cordgrass

Tradescantia ohiensis / Ohio Spiderwort

Solidago rigida / Stiff Goldenrod

Schizachyrium scoparium / Little Bluestem



OVERSEED W/ MIX OF 40% AVENA SATIVA, 40% ELYMUS VIRGINICUS, 20% TRIFOLIUM HYBRIDUM (560 OZ. PURE LIVE SEEDS PER ACRE) Bouteloua curtipendula / Side Oats Grama Plug 20% @ 18" oc Carex bicknellii / Prairie Sedge Plug 15% @ 18" oc 20% @ 9" oc Carex pensylvanica / Pennsylvania Sedge Deschampsia cespitosa / Tufted Hair Grass Plug 20% @ 18" oc Plug 5% @ 12" oc Liatris scariosa / Blazing Aster Plug 20% @ 18" oc Sporobolus heterolepis / Prairie Dropseed




DRY POND MIX OVERSEED W/ AVENA SATIVA (560 OZ. PURE LIVE SEEDS PER ACRE) Asclepias syriaca / Common Milkweed Plug 1% @ 18" oc Carex frankii / Frank's Sedge Plug 3% @ 9" oc Plug 3% @ 12" oc Carex Iurida / Lurid Sedge Carex normalis / Spreading Oval Sedge Plug 3% @ 18" oc Carex stipata / Awl-fruited Sedge Plug 3% @ 12" oc Carex vulpinoidea / Fox Sedge Elymus canadensis / Canada Wild Rye Elymus virginicus / Virginia Wild Rye Juncus effusus / Common Rush

Plug 3.5% @ 18" oc Plug 15% @ 18" oc Plug 15% @ 18" oc Plug 1% @ 18" oc Plug 2% @ 18" oc Plug 43% @ 18" oc Plug 1% @ 18" oc Plug 2% @ 18" oc

Plug 4% @ 12" oc

Plug 0.5% @ 18" oc Plug 3% @ 18" oc Plug 1% @ 12" oc







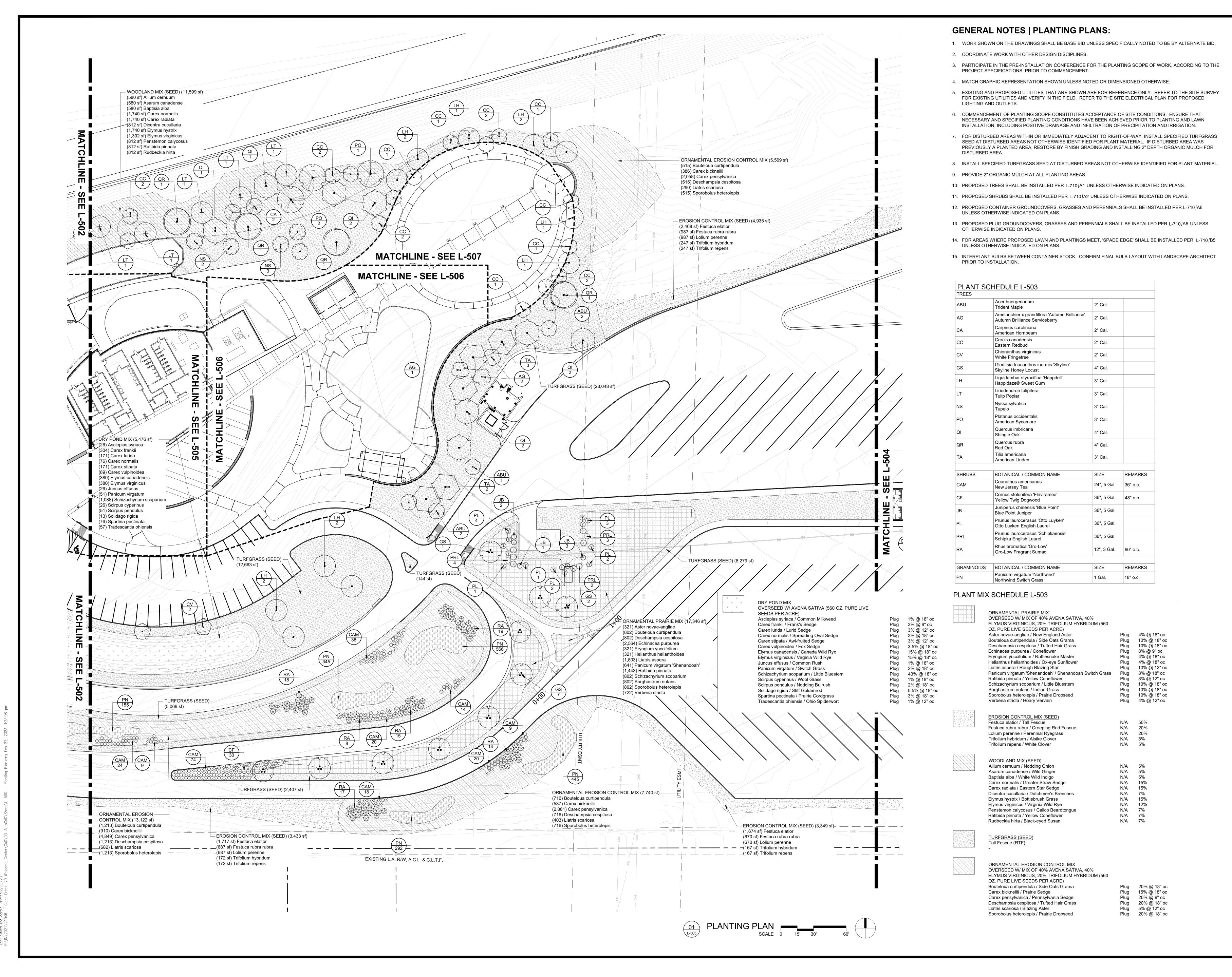


84003001-22-058-C1 **REST AREA**


Drawing Date: 2023/02/23 RATIO DAPW Approval:

Building Reference:

PLANTING PLAN







LANDSCAPE ARCHITECTURE
101 S Pennsylvania St.
Indianapolis, IN 46204
T: 317.633.4040
www.ratiodesign.com

3LIC WORKS PROJECT NO. 84003001-22-058 REST AREA INDIANA



PARTMENT OF ADMINISTRATIC

BLIC WORKS DIVISIO

M W467, INDIANA GOVERNMENT CENTER SOU

402 WEST WASHINGTON STREET

Revisions:

et Number:

84003001-22-058-C1
sition Number:

REST AREA

Requisition Number:

REST AREA

Account Number:

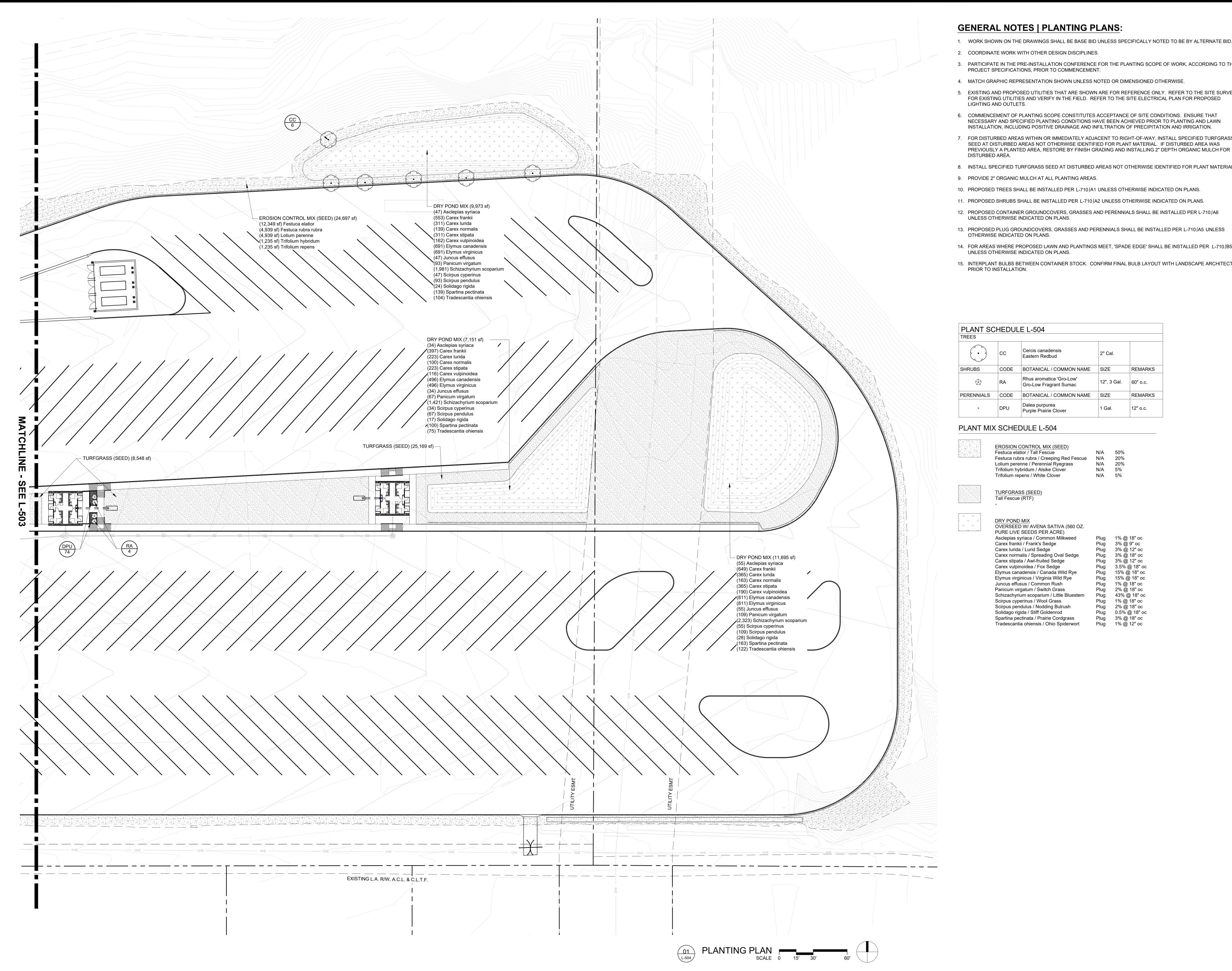
Designer:
RATIO
Drawing Date:
2023/02/23
Drafter:
Drawing Scale:

DAPW Approval:

Client Approval:

nt Approval:
erence Number:
1364

Sheet Name:
PLANTING PLAN



- 1. WORK SHOWN ON THE DRAWINGS SHALL BE BASE BID UNLESS SPECIFICALLY NOTED TO BE BY ALTERNATE BID.
- 2. COORDINATE WORK WITH OTHER DESIGN DISCIPLINES.
- 3. PARTICIPATE IN THE PRE-INSTALLATION CONFERENCE FOR THE PLANTING SCOPE OF WORK, ACCORDING TO THE PROJECT SPECIFICATIONS, PRIOR TO COMMENCEMENT.
- 4. MATCH GRAPHIC REPRESENTATION SHOWN UNLESS NOTED OR DIMENSIONED OTHERWISE.
- 5. EXISTING AND PROPOSED UTILITIES THAT ARE SHOWN ARE FOR REFERENCE ONLY. REFER TO THE SITE SURVEY FOR EXISTING UTILITIES AND VERIFY IN THE FIELD. REFER TO THE SITE ELECTRICAL PLAN FOR PROPOSED LIGHTING AND OUTLETS.
- 6. COMMENCEMENT OF PLANTING SCOPE CONSTITUTES ACCEPTANCE OF SITE CONDITIONS. ENSURE THAT NECESSARY AND SPECIFIED PLANTING CONDITIONS HAVE BEEN ACHIEVED PRIOR TO PLANTING AND LAWN
- INSTALLATION, INCLUDING POSITIVE DRAINAGE AND INFILTRATION OF PRECIPITATION AND IRRIGATION. 7. FOR DISTURBED AREAS WITHIN OR IMMEDIATELY ADJACENT TO RIGHT-OF-WAY, INSTALL SPECIFIED TURFGRASS SEED AT DISTURBED AREAS NOT OTHERWISE IDENTIFIED FOR PLANT MATERIAL. IF DISTURBED AREA WAS
- 8. INSTALL SPECIFIED TURFGRASS SEED AT DISTURBED AREAS NOT OTHERWISE IDENTIFIED FOR PLANT MATERIAL.
- 10. PROPOSED TREES SHALL BE INSTALLED PER L-710/A1 UNLESS OTHERWISE INDICATED ON PLANS.
- 11. PROPOSED SHRUBS SHALL BE INSTALLED PER L-710/A2 UNLESS OTHERWISE INDICATED ON PLANS.
- 12. PROPOSED CONTAINER GROUNDCOVERS, GRASSES AND PERENNIALS SHALL BE INSTALLED PER L-710/A6 UNLESS OTHERWISE INDICATED ON PLANS.
- 13. PROPOSED PLUG GROUNDCOVERS, GRASSES AND PERENNIALS SHALL BE INSTALLED PER L-710/A5 UNLESS OTHERWISE INDICATED ON PLANS.
- 14. FOR AREAS WHERE PROPOSED LAWN AND PLANTINGS MEET, 'SPADE EDGE' SHALL BE INSTALLED PER L-710/B5 UNLESS OTHERWISE INDICATED ON PLANS.
- 15. INTERPLANT BULBS BETWEEN CONTAINER STOCK. CONFIRM FINAL BULB LAYOUT WITH LANDSCAPE ARCHITECT PRIOR TO INSTALLATION.

PLANT SC TREES	HEDUL	.E L-504		
So de	СС	Cercis canadensis Eastern Redbud	2" Cal.	
SHRUBS	CODE	BOTANICAL / COMMON NAME	SIZE	REMARKS
\otimes	RA	Rhus aromatica 'Gro-Low' Gro-Low Fragrant Sumac	12", 3 Gal.	60" o.c.
PERENNIALS	CODE	BOTANICAL / COMMON NAME	SIZE	REMARKS
•	DPU	Dalea purpurea Purple Prairie Clover	1 Gal.	12" o.c.

PLANT MIX SCHEDULE L-504



EROSION CONTROL MIX (SEED) Festuca elatior / Tall Fescue Festuca rubra rubra / Creeping Red Fescue N/A 20%
Lolium perenne / Perennial Ryegrass N/A 20%
Trifolium hybridum / Alsike Clover N/A 5%
Trifolium repens / White Clover N/A 5%



TURFGRASS (SEED) Tall Fescue (RTF)

OVERSEED W/ AVENA SATIVA (560 OZ. PURE LIVE SEEDS PER ACRE) Asclepias syriaca / Common Milkweed Carex frankii / Frank's Sedge Carex Iurida / Lurid Sedge Carex normalis / Spreading Oval Sedge Carex stipata / Awl-fruited Sedge Carex vulpinoidea / Fox Sedge Elymus canadensis / Canada Wild Rye Elymus virginicus / Virginia Wild Rye Juncus effusus / Common Rush Panicum virgatum / Switch Grass Schizachyrium scoparium / Little Bluestem

Scirpus cyperinus / Wool Grass

Solidago rigida / Stiff Goldenrod

Scirpus pendulus / Nodding Bulrush


Spartina pectinata / Prairie Cordgrass


Tradescantia ohiensis / Ohio Spiderwort

Plug 3% @ 12" oc Plug 3.5% @ 18" oc Plug 15% @ 18" oc Plug 15% @ 18" oc Plug 1% @ 18" oc Plug 2% @ 18" oc Plug 43% @ 18" oc Plug 1% @ 18" oc Plug 2% @ 18" oc Plug 0.5% @ 18" oc Plug 3% @ 18" oc Plug 1% @ 12" oc

Plug 3% @ 9" oc Plug 3% @ 12" oc

Plug 3% @ 18" oc







LANDSCAPE ARCHITECTURE 101 S Pennsylvania St. Indianapolis, IN 46204 T: 317.633.4040 www.ratiodesign.com

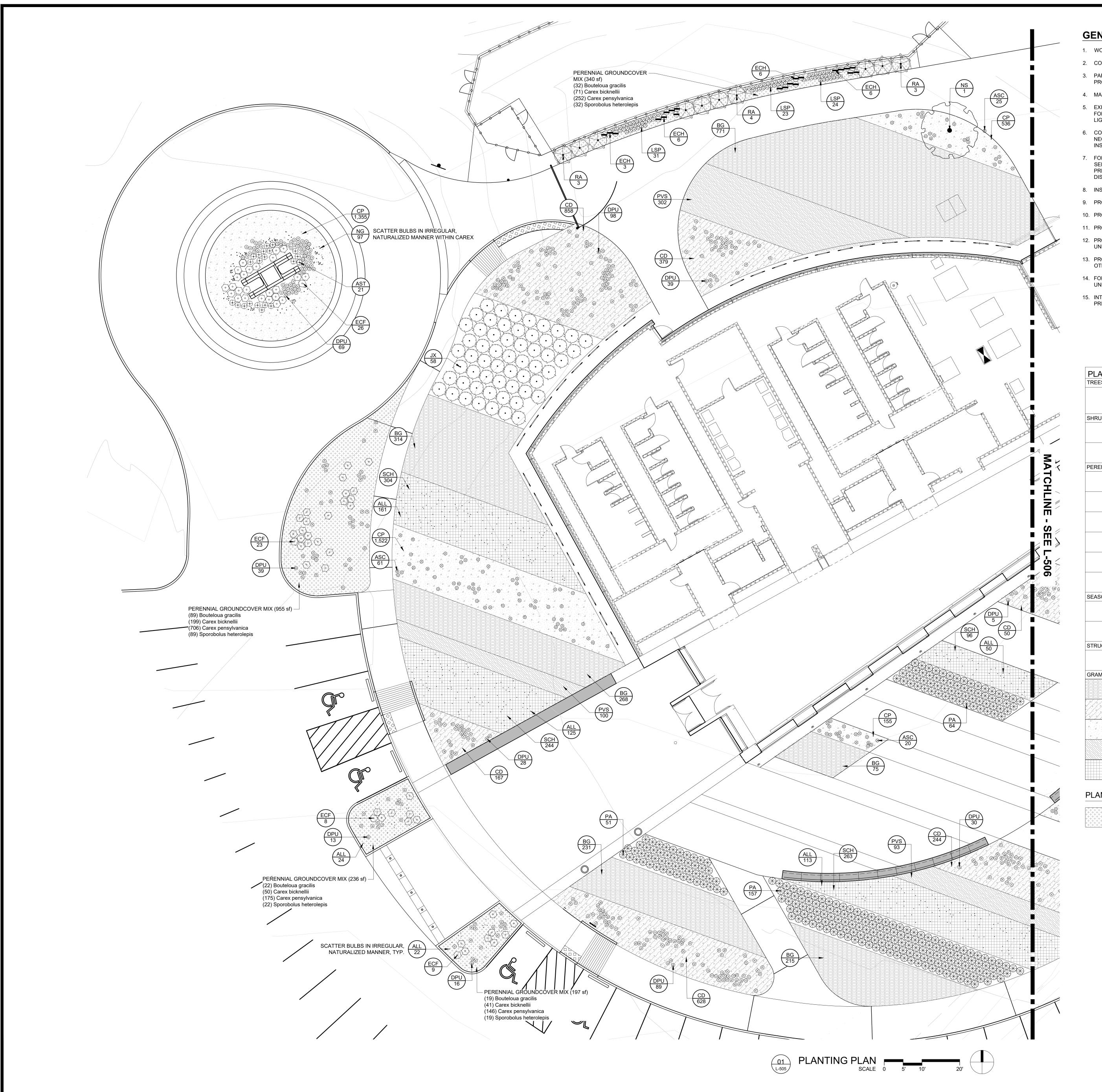


DEPARTME PUBLIC

Revisions:

ct Number:							
84003001-22-058-C1							
isition Number:							
REST AREA							
unt Number:							
	-						
ner:	Drawing Date:						
TIO	2023/02/23 -						
er:	Drawing Scale:						

PLANTING PLAN




- 1. WORK SHOWN ON THE DRAWINGS SHALL BE BASE BID UNLESS SPECIFICALLY NOTED TO BE BY ALTERNATE BID.
- 2. COORDINATE WORK WITH OTHER DESIGN DISCIPLINES.
- 3. PARTICIPATE IN THE PRE-INSTALLATION CONFERENCE FOR THE PLANTING SCOPE OF WORK, ACCORDING TO THE PROJECT SPECIFICATIONS, PRIOR TO COMMENCEMENT.
- 4. MATCH GRAPHIC REPRESENTATION SHOWN UNLESS NOTED OR DIMENSIONED OTHERWISE.
- 5. EXISTING AND PROPOSED UTILITIES THAT ARE SHOWN ARE FOR REFERENCE ONLY. REFER TO THE SITE SURVEY FOR EXISTING UTILITIES AND VERIFY IN THE FIELD. REFER TO THE SITE ELECTRICAL PLAN FOR PROPOSED LIGHTING AND OUTLETS.
- 6. COMMENCEMENT OF PLANTING SCOPE CONSTITUTES ACCEPTANCE OF SITE CONDITIONS. ENSURE THAT NECESSARY AND SPECIFIED PLANTING CONDITIONS HAVE BEEN ACHIEVED PRIOR TO PLANTING AND LAWN INSTALLATION, INCLUDING POSITIVE DRAINAGE AND INFILTRATION OF PRECIPITATION AND IRRIGATION.
- 7. FOR DISTURBED AREAS WITHIN OR IMMEDIATELY ADJACENT TO RIGHT-OF-WAY, INSTALL SPECIFIED TURFGRASS SEED AT DISTURBED AREAS NOT OTHERWISE IDENTIFIED FOR PLANT MATERIAL. IF DISTURBED AREA WAS PREVIOUSLY A PLANTED AREA, RESTORE BY FINISH GRADING AND INSTALLING 2" DEPTH ORGANIC MULCH FOR DISTURBED AREA.
- 8. INSTALL SPECIFIED TURFGRASS SEED AT DISTURBED AREAS NOT OTHERWISE IDENTIFIED FOR PLANT MATERIAL. 9. PROVIDE 2" ORGANIC MULCH AT ALL PLANTING AREAS.
- 10. PROPOSED TREES SHALL BE INSTALLED PER L-710/A1 UNLESS OTHERWISE INDICATED ON PLANS.
- 11. PROPOSED SHRUBS SHALL BE INSTALLED PER L-710/A2 UNLESS OTHERWISE INDICATED ON PLANS.
- 12. PROPOSED CONTAINER GROUNDCOVERS, GRASSES AND PERENNIALS SHALL BE INSTALLED PER L-710/A6 UNLESS OTHERWISE INDICATED ON PLANS.
- 13. PROPOSED PLUG GROUNDCOVERS, GRASSES AND PERENNIALS SHALL BE INSTALLED PER L-710/A5 UNLESS OTHERWISE INDICATED ON PLANS.
- 14. FOR AREAS WHERE PROPOSED LAWN AND PLANTINGS MEET, 'SPADE EDGE' SHALL BE INSTALLED PER L-710/B5 UNLESS OTHERWISE INDICATED ON PLANS.
- 15. INTERPLANT BULBS BETWEEN CONTAINER STOCK. CONFIRM FINAL BULB LAYOUT WITH LANDSCAPE ARCHITECT PRIOR TO INSTALLATION.

PLANT SCHEDULE L-505								
TREES	TREES							
	NS	Nyssa sylvatica Tupelo	3" Cal.					
SHRUBS	CODE	BOTANICAL / COMMON NAME	SIZE	REMARKS				
e de la companya de l	JX	Juniperus x 'Grey Owl' Grey Owl Juniper	24" W, 5 Gal.	48" o.c.				
	RA	Rhus aromatica 'Gro-Low' Gro-Low Fragrant Sumac	12", 3 Gal.	60" o.c.				
PERENNIALS	CODE	BOTANICAL / COMMON NAME	SIZE	REMARKS				
ۥ3	ASC	Asclepias tuberosa Butterfly Milkweed	1 Gal.	12" o.c.				
+	AST	Aster novae-angliae 'Purple Dome' Purple Dome New England Aster	1 Gal.	18" o.c.				
(+)	DPU	Dalea purpurea Purple Prairie Clover	1 Gal.	12" o.c.				
$\overline{\Theta}$	ECH	Echinacea purpurea Coneflower	1 Gal.	18" o.c.				
+>	ECF	Echinacea x 'Flame Thrower' Flame Thrower Coneflower	1 Gal.	24" o.c.				
	LSP	Liatris spicata Blazing Star	1 Gal.	12" o.c.				
SEASONAL COLOR	CODE	BOTANICAL / COMMON NAME	SIZE	REMARKS				
	ALL	Allium x 'Purple Sensation' Purple Sensation Ornamental Onion	Bulb	8" minimum o.c.				
	NG	Narcissus bulbocodium 'Golden Bells' Golden Bells Daffodil	Bulb	4" and 12" o.c.				
STRUCTURAL PERENNIAL	CODE	BOTANICAL / COMMON NAME	SIZE	REMARKS				
	PA	Perovskia atriplicifolia Russian Sage	1 Gal.	24" o.c.				
GRAMINOIDS	CODE	BOTANICAL / COMMON NAME	SIZE	REMARKS				
	BG	Bouteloua gracilis Blue Grama Grass	1 Gal.	18" o.c.				
	CD	Carex divulsa European Grey Sedge	Quart	12" o.c.				
	СР	Carex pensylvanica Pennsylvania Sedge	Quart	9" o.c.				
	PVS	Panicum virgatum 'Shenandoah' Shenandoah Switch Grass	1 Gal.	18" o.c.				
	SCH	Schizachyrium scoparium Little Bluestem	1 Gal.	18" o.c.				

PLANT MIX SCHEDULE L-505



PERENNIAL GROUNDCOVER MIX Bouteloua gracilis / Blue Grama Grass 1 Gal. 20% @ 18" oc Carex bicknellii / Prairie Sedge Quart 20% @ 12" oc Carex pensylvanica / Pennsylvania Sedge Quart 40% @ 9" oc Sporobolus heterolepis / Prairie Dropseed 1 Gal. 20% @ 18" oc



LANDSCAPE ARCHITECTURE 101 S Pennsylvania St. Indianapolis, IN 46204 T: 317.633.4040

www.ratiodesign.com



84003001-22-058-C1


Drawing Date: 2023/02/23 Designer: RATIO


PLANTING PLAN



- 1. WORK SHOWN ON THE DRAWINGS SHALL BE BASE BID UNLESS SPECIFICALLY NOTED TO BE BY ALTERNATE BID.
- 2. COORDINATE WORK WITH OTHER DESIGN DISCIPLINES.
- 3. PARTICIPATE IN THE PRE-INSTALLATION CONFERENCE FOR THE PLANTING SCOPE OF WORK, ACCORDING TO THE PROJECT SPECIFICATIONS, PRIOR TO COMMENCEMENT.
- 4. MATCH GRAPHIC REPRESENTATION SHOWN UNLESS NOTED OR DIMENSIONED OTHERWISE.
- 5. EXISTING AND PROPOSED UTILITIES THAT ARE SHOWN ARE FOR REFERENCE ONLY. REFER TO THE SITE SURVEY FOR EXISTING UTILITIES AND VERIFY IN THE FIELD. REFER TO THE SITE ELECTRICAL PLAN FOR PROPOSED LIGHTING AND OUTLETS.
- 6. COMMENCEMENT OF PLANTING SCOPE CONSTITUTES ACCEPTANCE OF SITE CONDITIONS. ENSURE THAT NECESSARY AND SPECIFIED PLANTING CONDITIONS HAVE BEEN ACHIEVED PRIOR TO PLANTING AND LAWN INSTALLATION, INCLUDING POSITIVE DRAINAGE AND INFILTRATION OF PRECIPITATION AND IRRIGATION.
- 7. FOR DISTURBED AREAS WITHIN OR IMMEDIATELY ADJACENT TO RIGHT-OF-WAY, INSTALL SPECIFIED TURFGRASS SEED AT DISTURBED AREAS NOT OTHERWISE IDENTIFIED FOR PLANT MATERIAL. IF DISTURBED AREA WAS PREVIOUSLY A PLANTED AREA, RESTORE BY FINISH GRADING AND INSTALLING 2" DEPTH ORGANIC MULCH FOR DISTURBED AREA.
- 8. INSTALL SPECIFIED TURFGRASS SEED AT DISTURBED AREAS NOT OTHERWISE IDENTIFIED FOR PLANT MATERIAL.9. PROVIDE 2" ORGANIC MULCH AT ALL PLANTING AREAS.
- 10. PROPOSED TREES SHALL BE INSTALLED PER L-710/A1 UNLESS OTHERWISE INDICATED ON PLANS.
- 11. PROPOSED SHRUBS SHALL BE INSTALLED PER L-710/A2 UNLESS OTHERWISE INDICATED ON PLANS.
- 12. PROPOSED CONTAINER GROUNDCOVERS, GRASSES AND PERENNIALS SHALL BE INSTALLED PER L-710/A6 UNLESS OTHERWISE INDICATED ON PLANS.
- 13. PROPOSED PLUG GROUNDCOVERS, GRASSES AND PERENNIALS SHALL BE INSTALLED PER L-710/A5 UNLESS OTHERWISE INDICATED ON PLANS.
- 14. FOR AREAS WHERE PROPOSED LAWN AND PLANTINGS MEET, 'SPADE EDGE' SHALL BE INSTALLED PER L-710/B5
- UNLESS OTHERWISE INDICATED ON PLANS.
- 15. INTERPLANT BULBS BETWEEN CONTAINER STOCK. CONFIRM FINAL BULB LAYOUT WITH LANDSCAPE ARCHITECT PRIOR TO INSTALLATION.

	100	Amelanchier x grandiflora 'Autumn Brilliance'	011 0 - 1	
•	AG	Autumn Brilliance Serviceberry	2" Cal.	
	СС	Cercis canadensis Eastern Redbud	2" Cal.	
	CV	Chionanthus virginicus White Fringetree	2" Cal.	
	СО	Cotinus obovatus American Smoke Tree	3" Cal.	
£(+)3	GI	Gleditsia triacanthos inermis 'Skycole' Skyline® Honey Locust	3" Cal.	
	NS	Nyssa sylvatica Tupelo	3" Cal.	
SHRUBS	CODE	BOTANICAL / COMMON NAME	SIZE	REMARKS
\odot	CAM	Ceanothus americanus New Jersey Tea	24", 5 Gal	36" o.c.
(+)	CF	Cornus stolonifera 'Flaviramea' Yellow Twig Dogwood	36", 5 Gal.	48" o.c.
	IV	Itea virginica 'Henry's Garnet' Henry's Garnet Sweetspire	36", 5 Gal.	48" o.c.
· ·	JX	Juniperus x 'Grey Owl' Grey Owl Juniper	24" W, 5 Gal.	48" o.c.
	РОР	Physocarpus opulifolius 'Bert Dart's G' Festivus Gold® Ninebark	36", 5 Gal.	36" o.c.
	RA	Rhus aromatica 'Gro-Low' Gro-Low Fragrant Sumac	12", 3 Gal.	60" o.c.
PERENNIALS	CODE	BOTANICAL / COMMON NAME	SIZE	REMARKS
€;3	ASC	Asclepias tuberosa Butterfly Milkweed	1 Gal.	12" o.c.
(+)	DPU	Dalea purpurea Purple Prairie Clover	1 Gal.	12" o.c.
	ECH	Echinacea purpurea Coneflower	1 Gal.	18" o.c.
*	EW	Echinacea purpurea 'White Swan' White Swan Coneflower	1 Gal.	18" o.c.
+	ECF	Echinacea x 'Flame Thrower' Flame Thrower Coneflower	1 Gal.	24" o.c.
	EM	Eurybia macrophylla Bigleaf Aster	1 Gal.	12" o.c.
	RAT	Ratibida pinnata Yellow Coneflower	1 Gal.	12" o.c.
SEASONAL COLOR	CODE	BOTANICAL / COMMON NAME	SIZE	REMARKS
	ALL	Allium x 'Purple Sensation' Purple Sensation Ornamental Onion	Bulb	8" minimum o.c.
	NG	Narcissus bulbocodium 'Golden Bells' Golden Bells Daffodil	Bulb	4" and 12" o.c.
STRUCTURAL PERENNIAL	CODE	BOTANICAL / COMMON NAME	SIZE	REMARKS
\otimes	PA	Perovskia atriplicifolia Russian Sage	1 Gal.	24" o.c.
€	SOL	Solidago rugosa 'Fireworks' Fireworks Wrinkleleaf Goldenrod	1 Gal.	18" o.c.
GROUND COVERS	CODE	BOTANICAL / COMMON NAME	SIZE	REMARKS
	TS	Turf Sod Tall Fescue (RTF)	N/A	
GRAMINOIDS	CODE	BOTANICAL / COMMON NAME	SIZE	REMARKS
	BG	Bouteloua gracilis Blue Grama Grass	1 Gal.	18" o.c.
	CD	Carex divulsa European Grey Sedge	Quart	12" o.c.
	СР	Carex pensylvanica Pennsylvania Sedge	Quart	9" o.c.
	PVS	Panicum virgatum 'Shenandoah' Shenandoah Switch Grass	1 Gal.	18" o.c.
	SCH	Schizachyrium scoparium	1 Gal.	18" o.c.







www.ratiodesign.com

3LIC WORKS PROJECT NO. 84003001-22-058 REST AREA INDIANA



DEPARTMENT OF ADMINISTRATION PUBLIC WORKS DIVISION ROOM W467, INDIANA GOVERNMENT CENTER SOUT

ject Number:

84003001-22-058-C1

Juisition Number:

REST AREA

count Number:

signer:

ATIO

Drawing Date:

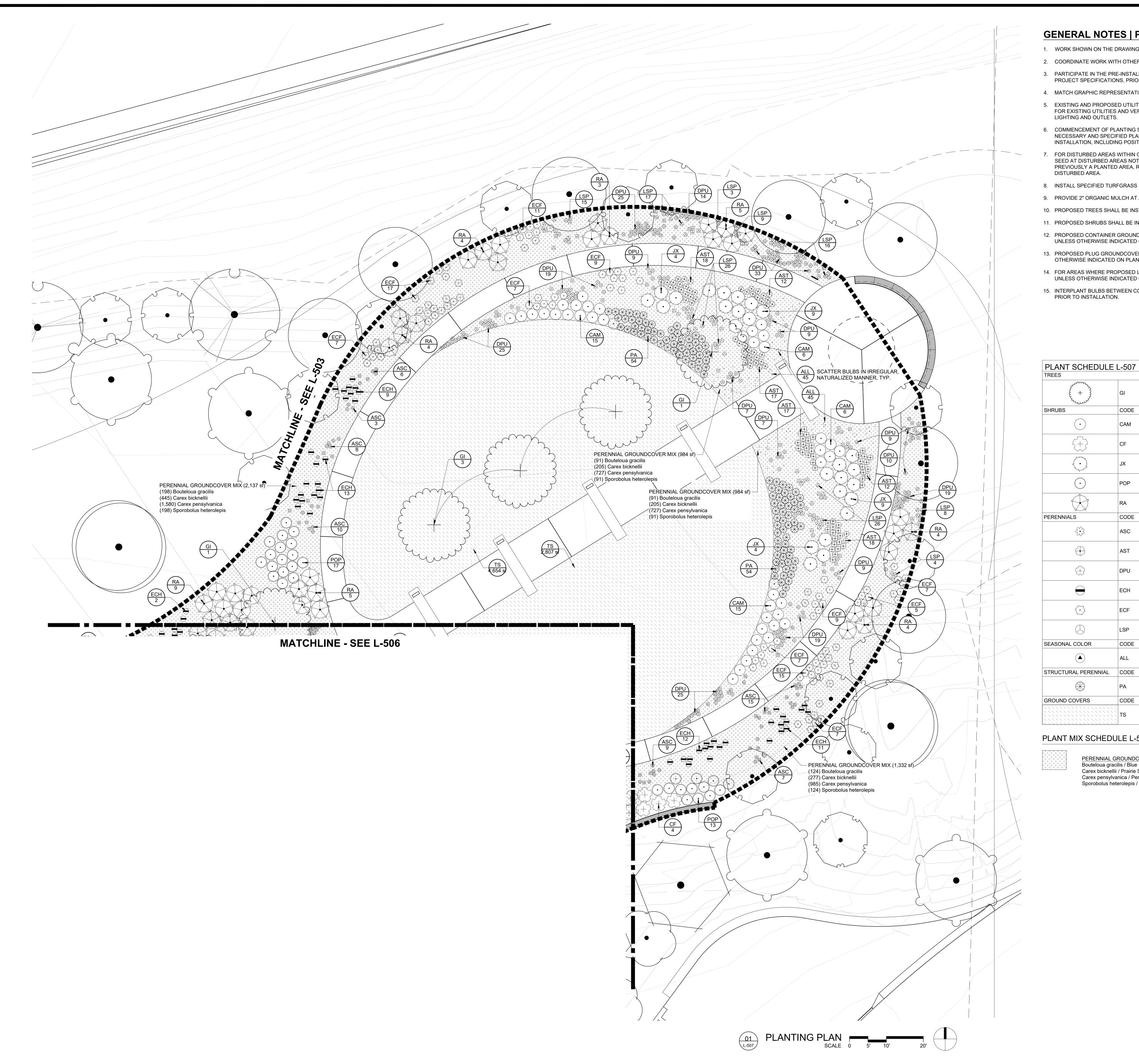
2023/02/23

Drawing Date:
2023/02/23 Drawing Scale:
Drawing Scale:
W Approval:
Approval:

Reference Number:

130
Building Reference:

Sheet Name:
PLANTING PLAN



- 1. WORK SHOWN ON THE DRAWINGS SHALL BE BASE BID UNLESS SPECIFICALLY NOTED TO BE BY ALTERNATE BID.
- 2. COORDINATE WORK WITH OTHER DESIGN DISCIPLINES.
- 3. PARTICIPATE IN THE PRE-INSTALLATION CONFERENCE FOR THE PLANTING SCOPE OF WORK, ACCORDING TO THE PROJECT SPECIFICATIONS, PRIOR TO COMMENCEMENT.
- 4. MATCH GRAPHIC REPRESENTATION SHOWN UNLESS NOTED OR DIMENSIONED OTHERWISE.
- 5. EXISTING AND PROPOSED UTILITIES THAT ARE SHOWN ARE FOR REFERENCE ONLY. REFER TO THE SITE SURVEY FOR EXISTING UTILITIES AND VERIFY IN THE FIELD. REFER TO THE SITE ELECTRICAL PLAN FOR PROPOSED LIGHTING AND OUTLETS.
- 6. COMMENCEMENT OF PLANTING SCOPE CONSTITUTES ACCEPTANCE OF SITE CONDITIONS. ENSURE THAT NECESSARY AND SPECIFIED PLANTING CONDITIONS HAVE BEEN ACHIEVED PRIOR TO PLANTING AND LAWN


INSTALLATION, INCLUDING POSITIVE DRAINAGE AND INFILTRATION OF PRECIPITATION AND IRRIGATION.


- 7. FOR DISTURBED AREAS WITHIN OR IMMEDIATELY ADJACENT TO RIGHT-OF-WAY, INSTALL SPECIFIED TURFGRASS SEED AT DISTURBED AREAS NOT OTHERWISE IDENTIFIED FOR PLANT MATERIAL. IF DISTURBED AREA WAS PREVIOUSLY A PLANTED AREA, RESTORE BY FINISH GRADING AND INSTALLING 2" DEPTH ORGANIC MULCH FOR DISTURBED AREA.
- 8. INSTALL SPECIFIED TURFGRASS SEED AT DISTURBED AREAS NOT OTHERWISE IDENTIFIED FOR PLANT MATERIAL. 9. PROVIDE 2" ORGANIC MULCH AT ALL PLANTING AREAS.
- 10. PROPOSED TREES SHALL BE INSTALLED PER L-710/A1 UNLESS OTHERWISE INDICATED ON PLANS.
- 11. PROPOSED SHRUBS SHALL BE INSTALLED PER L-710/A2 UNLESS OTHERWISE INDICATED ON PLANS.
- 12. PROPOSED CONTAINER GROUNDCOVERS, GRASSES AND PERENNIALS SHALL BE INSTALLED PER L-710/A6 UNLESS OTHERWISE INDICATED ON PLANS.
- 13. PROPOSED PLUG GROUNDCOVERS, GRASSES AND PERENNIALS SHALL BE INSTALLED PER L-710/A5 UNLESS OTHERWISE INDICATED ON PLANS.
- 14. FOR AREAS WHERE PROPOSED LAWN AND PLANTINGS MEET, 'SPADE EDGE' SHALL BE INSTALLED PER L-710/B5 UNLESS OTHERWISE INDICATED ON PLANS.
- 15. INTERPLANT BULBS BETWEEN CONTAINER STOCK. CONFIRM FINAL BULB LAYOUT WITH LANDSCAPE ARCHITECT PRIOR TO INSTALLATION.

£ + 33	GI	Gleditsia triacanthos inermis 'Skycole' Skyline® Honey Locust	3" Cal.	
SHRUBS	CODE	BOTANICAL / COMMON NAME	SIZE	REMARKS
$\overline{\bullet}$	CAM	Ceanothus americanus New Jersey Tea	24", 5 Gal	36" o.c.
(+)	CF	Cornus stolonifera 'Flaviramea' Yellow Twig Dogwood	36", 5 Gal.	48" o.c.
	JX	Juniperus x 'Grey Owl' Grey Owl Juniper	24" W, 5 Gal.	48" o.c.
£.	POP	Physocarpus opulifolius 'Bert Dart's G' Festivus Gold® Ninebark	36", 5 Gal.	36" o.c.
	RA	Rhus aromatica 'Gro-Low' Gro-Low Fragrant Sumac	12", 3 Gal.	60" o.c.
PERENNIALS	CODE	BOTANICAL / COMMON NAME	SIZE	REMARKS
£;3	ASC	Asclepias tuberosa Butterfly Milkweed	1 Gal.	12" o.c.
	AST	Aster novae-angliae 'Purple Dome' Purple Dome New England Aster	1 Gal.	18" o.c.
(+)	DPU	Dalea purpurea Purple Prairie Clover	1 Gal.	12" o.c.
$\overline{\bigcirc}$	ECH	Echinacea purpurea Coneflower	1 Gal.	18" o.c.
+>	ECF	Echinacea x 'Flame Thrower' Flame Thrower Coneflower	1 Gal.	24" o.c.
	LSP	Liatris spicata Blazing Star	1 Gal.	12" o.c.
SEASONAL COLOR	CODE	BOTANICAL / COMMON NAME	SIZE	REMARKS
	ALL	Allium x 'Purple Sensation' Purple Sensation Ornamental Onion	Bulb	8" minimum o.d
STRUCTURAL PERENNIAL	CODE	BOTANICAL / COMMON NAME	SIZE	REMARKS
\otimes	PA	Perovskia atriplicifolia Russian Sage	1 Gal.	24" o.c.
GROUND COVERS	CODE	BOTANICAL / COMMON NAME	SIZE	REMARKS
	TS	Turf Sod Tall Fescue (RTF)	N/A	

PLANT MIX SCHEDULE L-507

PERENNIAL GROUNDCOVER MIX
Bouteloua gracilis / Blue Grama Grass Bouteloua gracilis / Blue Grama Grass 1 Gal. 20% @ 18" oc Carex bicknellii / Prairie Sedge Quart 20% @ 12" oc Carex pensylvanica / Pennsylvania Sedge Quart 40% @ 9" oc Sporobolus heterolepis / Prairie Dropseed 1 Gal. 20% @ 18" oc









84003001-22-058-C1

Sheet Name:
PLANTING PLAN

PLANT SCHEDULE	: (TOTA	L)			
TREES	ABU	Acer buergerianum Trident Maple	2" Cal.	5	
	AG	Amelanchier x grandiflora 'Autumn Brilliance' Autumn Brilliance Serviceberry	2" Cal.	7	
	CA	Carpinus caroliniana American Hornbeam	2" Cal.	2	
	CC	Cercis canadensis Eastern Redbud	2" Cal.	34	
	CV	Chionanthus virginicus White Fringetree	2" Cal.	9	
	СО	Cotinus obovatus American Smoke Tree	3" Cal.	3	
£ + 3	GI	Gleditsia triacanthos inermis 'Skycole' Skyline® Honey Locust	3" Cal.	7	
••	GS	Gleditsia triacanthos inermis 'Skyline' Skyline Honey Locust	4" Cal.	18	
·	LH	Liquidambar styraciflua 'Happdell' Happidaze® Sweet Gum	3" Cal.	11	
+	LT	Liriodendron tulipifera Tulip Poplar	3" Cal.	5	
	NS	Nyssa sylvatica Tupelo	3" Cal.	21	
	РО	Platanus occidentalis American Sycamore	3" Cal.	3	
	QI	Quercus imbricaria Shingle Oak	4" Cal.	8	
	QR	Quercus rubra Red Oak	4" Cal.	4	
•	ТА	Tilia americana American Linden	3" Cal.	5	
SHRUBS	CODE	BOTANICAL / COMMON NAME Ceanothus americanus New Jersey Tea	SIZE 24", 5 Gal	QTY 328	REMARKS 36" o.c.
(+)	CF	Cornus stolonifera 'Flaviramea' Yellow Twig Dogwood	36", 5 Gal.	172	48" o.c.
(<u>*</u>)	IV	Itea virginica 'Henry's Garnet' Henry's Garnet Sweetspire	36", 5 Gal.	23	48" o.c.
Marion for the second s	JB	Juniperus chinensis 'Blue Point' Blue Point Juniper	36", 5 Gal.	6	
\odot	JX	Juniperus x 'Grey Owl' Grey Owl Juniper	24" W, 5 Gal.	172	48" o.c.
\odot	POP	Physocarpus opulifolius 'Bert Dart's G' Festivus Gold® Ninebark	36", 5 Gal.	65	36" o.c.
	PL	Prunus laurocerasus 'Otto Luyken' Otto Luyken English Laurel	36", 5 Gal.	13	
7 · · · · · · · · · · · · · · · · · · ·	PRL	Prunus laurocerasus 'Schipkaensis' Schipka English Laurel	36", 5 Gal.	9	
	RA	Rhus aromatica 'Gro-Low' Gro-Low Fragrant Sumac	12", 3 Gal.	195	60" o.c.
PERENNIALS	CODE	BOTANICAL / COMMON NAME	SIZE	QTY	REMARKS
£3	ASC	Asclepias tuberosa Butterfly Milkweed	1 Gal.	457	12" o.c.
	AST	Aster novae-angliae 'Purple Dome' Purple Dome New England Aster	1 Gal.	115	18" o.c.
(+)	DPU	Dalea purpurea Purple Prairie Clover	1 Gal.	1,006	12" o.c.
Θ	ECH	Echinacea purpurea Coneflower	1 Gal.	207	18" o.c.
*	EW	Echinacea purpurea 'White Swan' White Swan Coneflower	1 Gal.	68	18" o.c.
(+)	ECF	Echinacea x 'Flame Thrower' Flame Thrower Coneflower	1 Gal.	221	24" o.c.
	EM	Eurybia macrophylla Bigleaf Aster	1 Gal.	75	12" o.c.
	LSP	Liatris spicata Blazing Star	1 Gal.	205	12" o.c.
***	RAT	Ratibida pinnata Yellow Coneflower	1 Gal.	134	12" o.c.
SEASONAL COLOR	CODE	BOTANICAL / COMMON NAME Allium x 'Purple Sensation'	SIZE	QTY	REMARKS
(<u>A</u>)	ALL	Purple Sensation Ornamental Onion Narcissus bulbocodium 'Golden Bells'	Bulb	1,164	8" minimum o.c.
STRUCTURAL PERENNIAL	NG CODE	Narcissus bulbocodium 'Golden Bells' Golden Bells Daffodil BOTANICAL / COMMON NAME	Bulb	307 QTY	4" and 12" o.c.
STRUCTURAL PERENNIAL	PA	Perovskia atriplicifolia	SIZE 1 Gal.	464	24" o.c.
~~~		Russian Sage Solidago rugosa 'Fireworks'			
{	SOL	Fireworks Wrinkleleaf Goldenrod	1 Gal.	130	18" o.c.

GROUND COVERS					
	TS	Turf Sod Tall Fescue (RTF)	N/A	9,283 sf	
GRAMINOIDS	CODE	BOTANICAL / COMMON NAME	SIZE	QTY	REMARKS
	BG	Bouteloua gracilis Blue Grama Grass	1 Gal.	2,866	18" o.c.
	CD	Carex divulsa European Grey Sedge	Quart	4,576	12" o.c.
	СР	Carex pensylvanica Pennsylvania Sedge	Quart	7,141	9" o.c.
	PN	Panicum virgatum 'Northwind' Northwind Switch Grass	1 Gal.	2,150	18" o.c.
	PVS	Panicum virgatum 'Shenandoah' Shenandoah Switch Grass	1 Gal.	1,129	18" o.c.
	SCH	Schizachyrium scoparium Little Bluestem	1 Gal.	2,153	18" o.c.
PERENNIAL	CODE	BOTANICAL / COMMON NAME	SIZE	QTY	REMARKS
	ES	Eupatorium purpureum Joe Pye Weed	1 Gal.	1,178	18" o.c.

+ '+ '+ '+ '+ '+ ' + '+ '+ '+ '+ '+ ' + '+ '+ '+ '+ '+ '	PERENNIAL GROUNDCOVER MIX	15,210 sf		
'+'+'+'+'+' +'+'+'+'+'+'	Bouteloua gracilis / Blue Grama Grass Carex bicknellii / Prairie Sedge	1,406 3,162	1 Gal. Quart	20% @ 18" oc 20% @ 12" oc
	Carex pensylvanica / Pennsylvania Sedge 9" o.c.	11,241	Quart	40% @ 9" oc
	Sporobolus heterolepis / Prairie Dropseed	1,406	1 Gal.	20% @ 18" oc
	ORNAMENTAL PRAIRIE MIX OVERSEED W/ MIX OF 40% AVENA SATIVA, 40% ELYMUS VIRGINICUS, 20% TRIFOLIUM HYBRIDUM (560 OZ. PURE LIVE SEEDS PER ACRE)	41,495 sf		
	Aster novae-angliae / New England Aster Bouteloua curtipendula / Side Oats Grama Deschampsia cespitosa / Tufted Hair Grass Echinacea purpurea / Coneflower	767 1,917 1,917 6,134	Plug Plug Plug Plug	4% @ 18" oc 10% @ 18" oc 10% @ 18" oc 8% @ 9" oc
	Eryngium yuccifolium / Rattlesnake Master Helianthus helianthoides / Ox-eye Sunflower Liatris aspera / Rough Blazing Star Panicum virgatum 'Shenandoah' / Shenandoah Switch Grass	767 767 4,313 1,534	Plug Plug Plug Plug	4% @ 18" oc 4% @ 18" oc 10% @ 12" oc 8% @ 18" oc
	Ratibida pinnata / Yellow Coneflower Schizachyrium scoparium / Little Bluestem	3,450 1,917	Plug Plug	8% @ 12" oc 10% @ 18" oc
	Sorghastrum nutans / Indian Grass	1,917	Plug	10% @ 18" oc
	Sporobolus heterolepis / Prairie Dropseed Verbena stricta / Hoary Vervain	1,917 1,725	Plug Plug	10% @ 18" oc 4% @ 12" oc
	EROSION CONTROL MIX (SEED)	62,906 sf		
	Festuca elatior / Tall Fescue Festuca rubra rubra / Creeping Red Fescue	31,453 sf 12,581 sf	N/A N/A	50% 20%
	Lolium perenne / Perennial Ryegrass Trifolium hybridum / Alsike Clover	12,581 sf 3,145 sf	N/A N/A	20% 5%
	Trifolium repens / White Clover	3,145 sf	N/A	5%
	WOODLAND MIX (SEED) Allium cernuum / Nodding Onion	15,843 sf 792 sf	N/A	5%
	Asarum canadense / Wild Ginger Baptisia alba / White Wild Indigo	792 sf 792 sf	N/A N/A	5% 5%
	Carex normalis / Greater Straw Sedge Carex radiata / Eastern Star Sedge	2,376 sf 2,376 sf	N/A N/A	15% 15%
	Dicentra cucullaria / Dutchmen's Breeches	1,109 sf	N/A	7%
	Elymus hystrix / Bottlebrush Grass Elymus virginicus / Virginia Wild Rye	2,376 sf 1,901 sf	N/A N/A	15% 12%
	Penstemon calycosus / Calico Beardtongue Ratibida pinnata / Yellow Coneflower	1,109 sf 1,109 sf	N/A N/A	7% 7%
r / 1, 1/1 , 1 / 2 / r	Rudbeckia hirta / Black-eyed Susan	1,109 sf	N/A	7%
	TURFGRASS (SEED) Tall Fescue (RTF) -	108,038 sf		
	ORNAMENTAL EROSION CONTROL MIX OVERSEED W/ MIX OF 40% AVENA SATIVA, 40%	31,115 sf		
	ELYMUS VIRGINICUS, 20% TRIFOLIUM HYBRIDUM (560 OZ. PURE LIVE SEEDS PER ACRE)			
	Bouteloua curtipendula / Side Oats Grama Carex bicknellii / Prairie Sedge	2,875 2,156	Plug Plug	20% @ 18" od 15% @ 18" od
	Carex pensylvanica / Pennsylvania Sedge Deschampsia cespitosa / Tufted Hair Grass	11,498 2,875	Plug Plug	20% @ 9" oc 20% @ 18" oc
	Liatris scariosa / Blazing Aster Sporobolus heterolepis / Prairie Dropseed	1,617 2,875	Plug Plug	5% @ 12" oc 20% @ 18" oc
Ψ Ψ Ψ Ψ	DRY POND MIX	55,335 sf		
Ψ Ψ Ψ Ψ	OVERSEED W/ AVENA SATIVA (560 OZ. PURE LIVE SEEDS PER ACRE)	00,000 0.		
	Asclepias syriaca / Common Milkweed Carex frankii / Frank's Sedge	256 3,067	Plug Plug	1% @ 18" oc 3% @ 9" oc
	Carex Iurida / Lurid Sedge Carex normalis / Spreading Oval Sedge	1,726 767	Plug Plug	3% @ 12" oc 3% @ 18" oc
	Carex stipata / Awl-fruited Sedge	1,726	Plug	3% @ 12" oc
	Carex vulpinoidea / Fox Sedge Elymus canadensis / Canada Wild Rye	895 3,834	Plug Plug	3.5% @ 18" o 15% @ 18" oc
	Elymus virginicus / Virginia Wild Rye Juncus effusus / Common Rush	3,834 256	Plug Plug	15% @ 18" oc 1% @ 18" oc
	Panicum virgatum / Switch Grass Schizachyrium scoparium / Little Bluestem	512 10,991	Plug Plug	2% @ 18" oc 43% @ 18" o
	Scirpus cyperinus / Wool Grass	256	Plug	1% @ 18" oc
	Scirpus pendulus / Nodding Bulrush Solidago rigida / Stiff Goldenrod	512 128	Plug Plug	2% @ 18" oc 0.5% @ 18" o
	Spartina pectinata / Prairie Cordgrass	767	Plug	3% @ 18" oc

- 1. WORK SHOWN ON THE DRAWINGS SHALL BE BASE BID UNLESS SPECIFICALLY NOTED TO BE BY ALTERNATE BID.
- 2. COORDINATE WORK WITH OTHER DESIGN DISCIPLINES.
- 3. PARTICIPATE IN THE PRE-INSTALLATION CONFERENCE FOR THE PLANTING SCOPE OF WORK, ACCORDING TO THE PROJECT SPECIFICATIONS, PRIOR TO COMMENCEMENT.
- 4. MATCH GRAPHIC REPRESENTATION SHOWN UNLESS NOTED OR DIMENSIONED OTHERWISE.
- 5. EXISTING AND PROPOSED UTILITIES THAT ARE SHOWN ARE FOR REFERENCE ONLY. REFER TO THE SITE SURVEY
- FOR EXISTING UTILITIES AND VERIFY IN THE FIELD. REFER TO THE SITE ELECTRICAL PLAN FOR PROPOSED LIGHTING AND OUTLETS.
- 6. COMMENCEMENT OF PLANTING SCOPE CONSTITUTES ACCEPTANCE OF SITE CONDITIONS. ENSURE THAT NECESSARY AND SPECIFIED PLANTING CONDITIONS HAVE BEEN ACHIEVED PRIOR TO PLANTING AND LAWN INSTALLATION, INCLUDING POSITIVE DRAINAGE AND INFILTRATION OF PRECIPITATION AND IRRIGATION.
- 7. FOR DISTURBED AREAS WITHIN OR IMMEDIATELY ADJACENT TO RIGHT-OF-WAY, INSTALL SPECIFIED TURFGRASS SEED AT DISTURBED AREAS NOT OTHERWISE IDENTIFIED FOR PLANT MATERIAL. IF DISTURBED AREA WAS PREVIOUSLY A PLANTED AREA, RESTORE BY FINISH GRADING AND INSTALLING 2" DEPTH ORGANIC MULCH FOR DISTURBED AREA.
- 8. INSTALL SPECIFIED TURFGRASS SEED AT DISTURBED AREAS NOT OTHERWISE IDENTIFIED FOR PLANT MATERIAL. 9. PROVIDE 2" ORGANIC MULCH AT ALL PLANTING AREAS.
- 10. PROPOSED TREES SHALL BE INSTALLED PER L-710/A1 UNLESS OTHERWISE INDICATED ON PLANS.
- 11. PROPOSED SHRUBS SHALL BE INSTALLED PER L-710/A2 UNLESS OTHERWISE INDICATED ON PLANS.
- 12. PROPOSED CONTAINER GROUNDCOVERS, GRASSES AND PERENNIALS SHALL BE INSTALLED PER L-710/A6 UNLESS OTHERWISE INDICATED ON PLANS.
- 13. PROPOSED PLUG GROUNDCOVERS, GRASSES AND PERENNIALS SHALL BE INSTALLED PER L-710/A5 UNLESS OTHERWISE INDICATED ON PLANS.
- 14. FOR AREAS WHERE PROPOSED LAWN AND PLANTINGS MEET, 'SPADE EDGE' SHALL BE INSTALLED PER L-710/B5 UNLESS OTHERWISE INDICATED ON PLANS.
- 15. INTERPLANT BULBS BETWEEN CONTAINER STOCK. CONFIRM FINAL BULB LAYOUT WITH LANDSCAPE ARCHITECT PRIOR TO INSTALLATION.









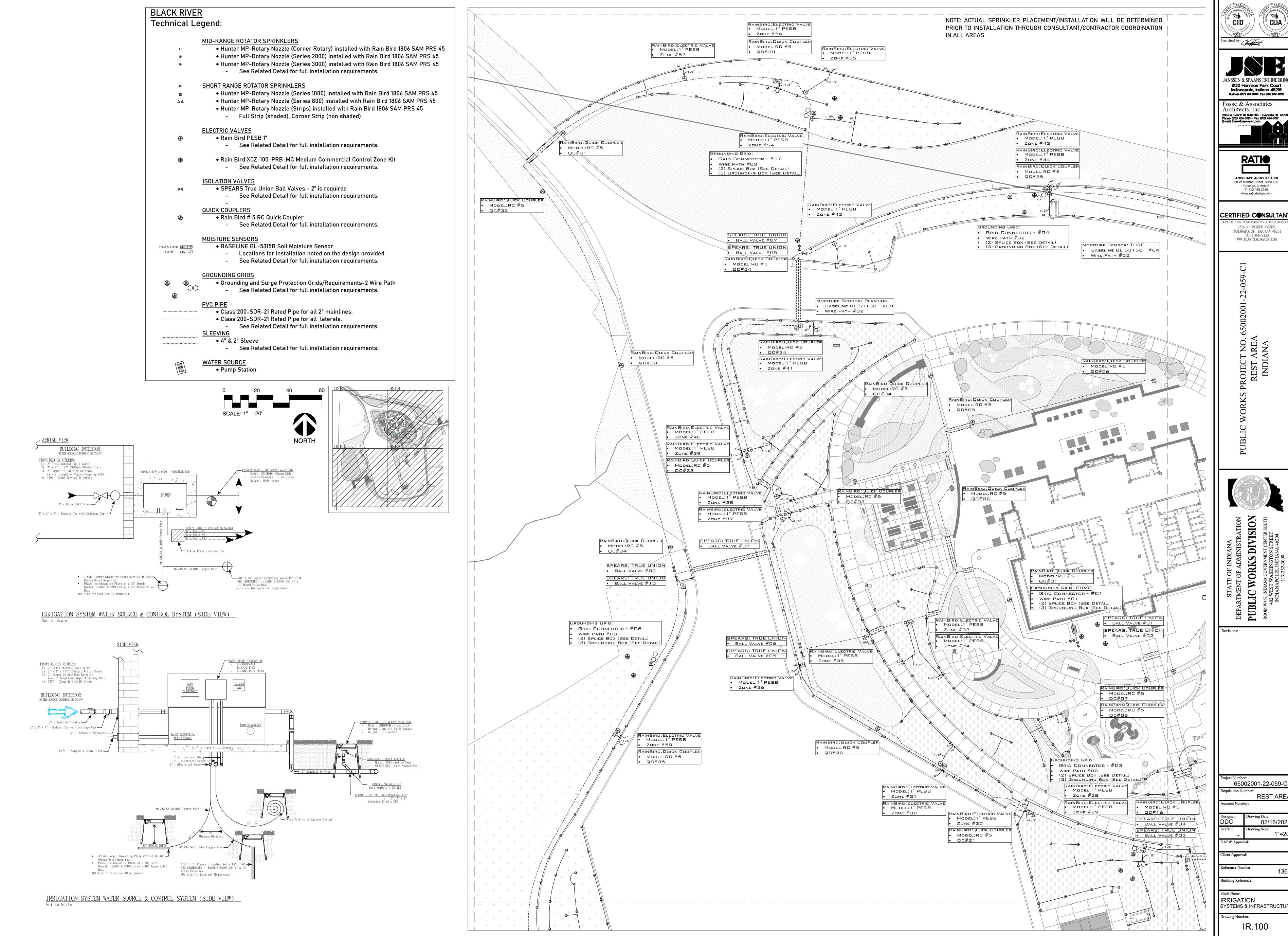
STATE OF INDIANA
DEPARTMENT OF ADMINISTRATION
PUBLIC WORKS DIVISION
ROOM W467, INDIANA GOVERNMENT CENTER SOUTH
402 WEST WASHINGTON STREET
INDIANAPOLIS, INDIANA 46204

BID SET

2023/02/08

Project Number: 84003001-22-058-C1

PLANT SCHEDULE








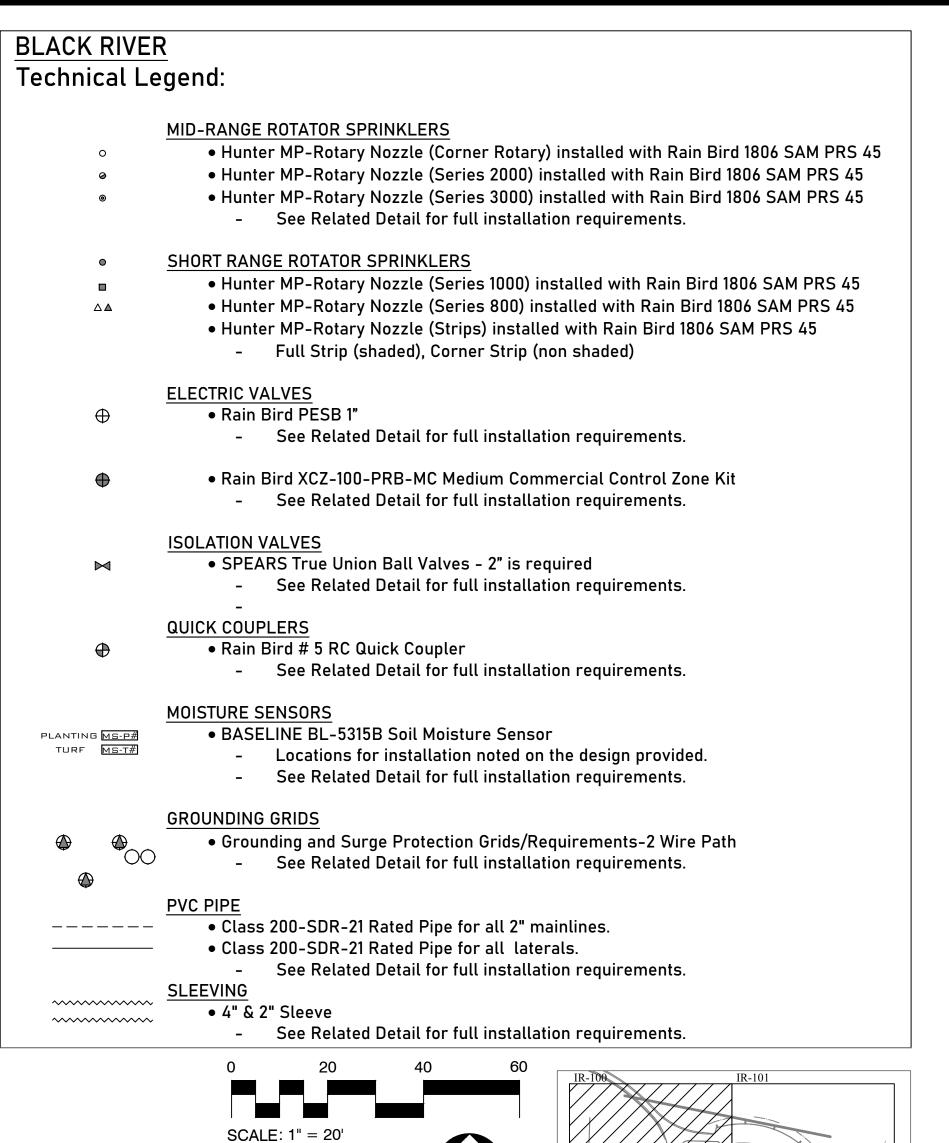


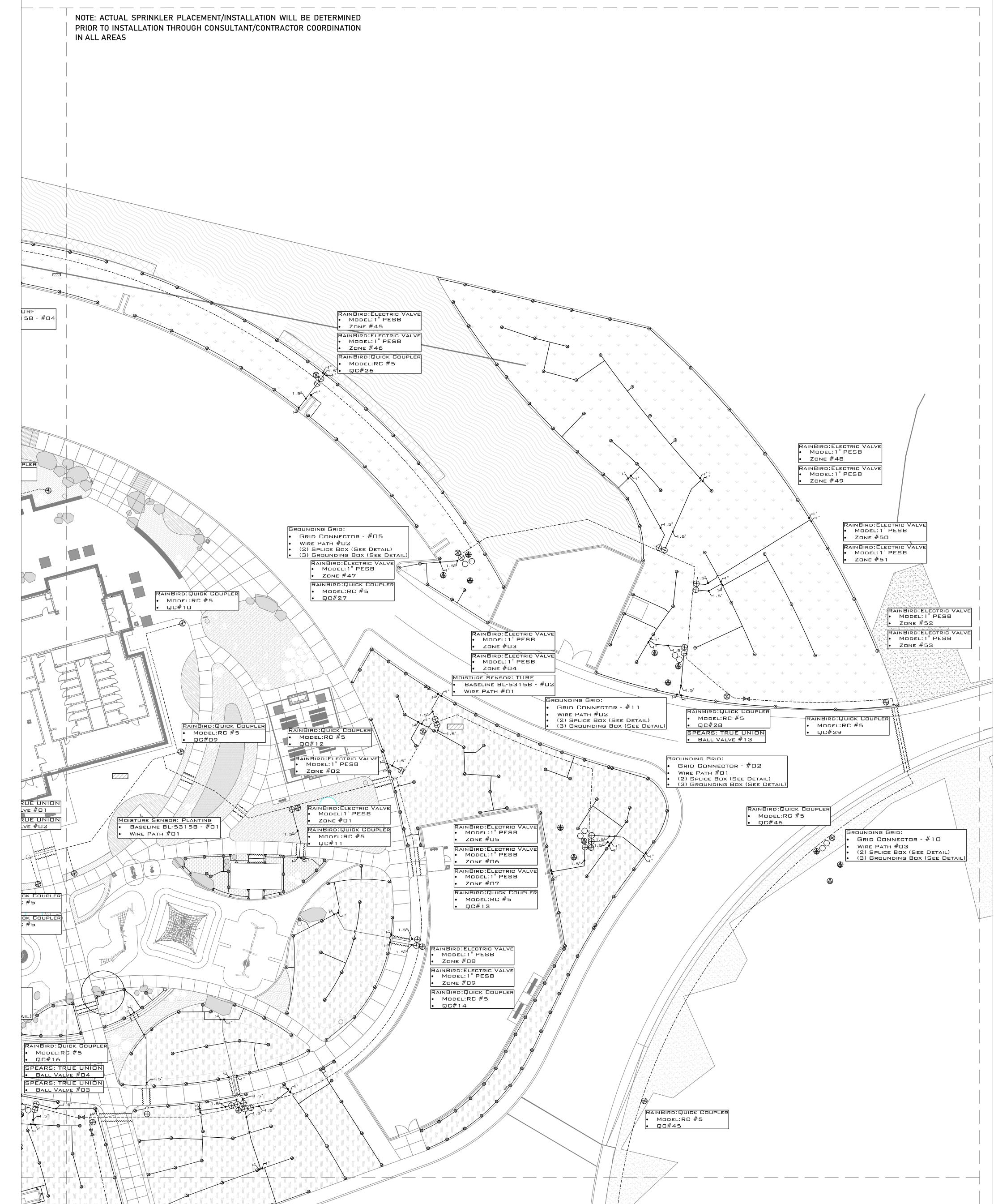
CERTIFIED CONSULTANTS



65002001-22-059-C **REST AREA** 

02/16/202









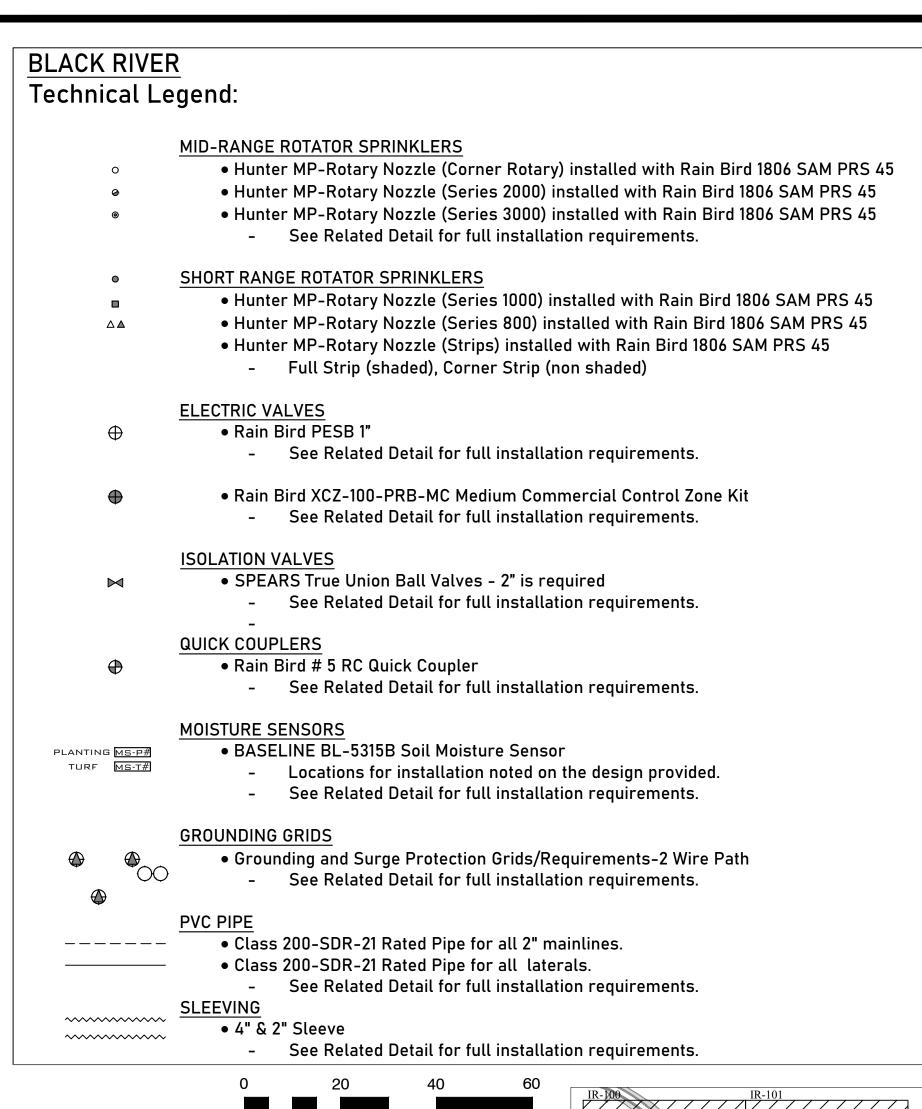
WORKS DIVISION

65002001-22-059-C **REST AREA** 

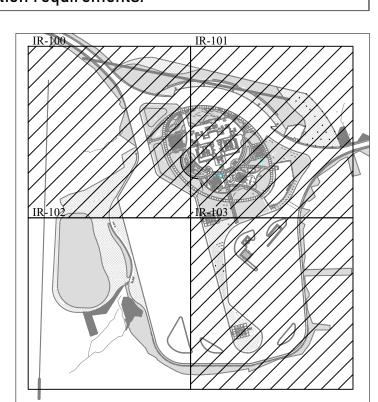
02/16/202

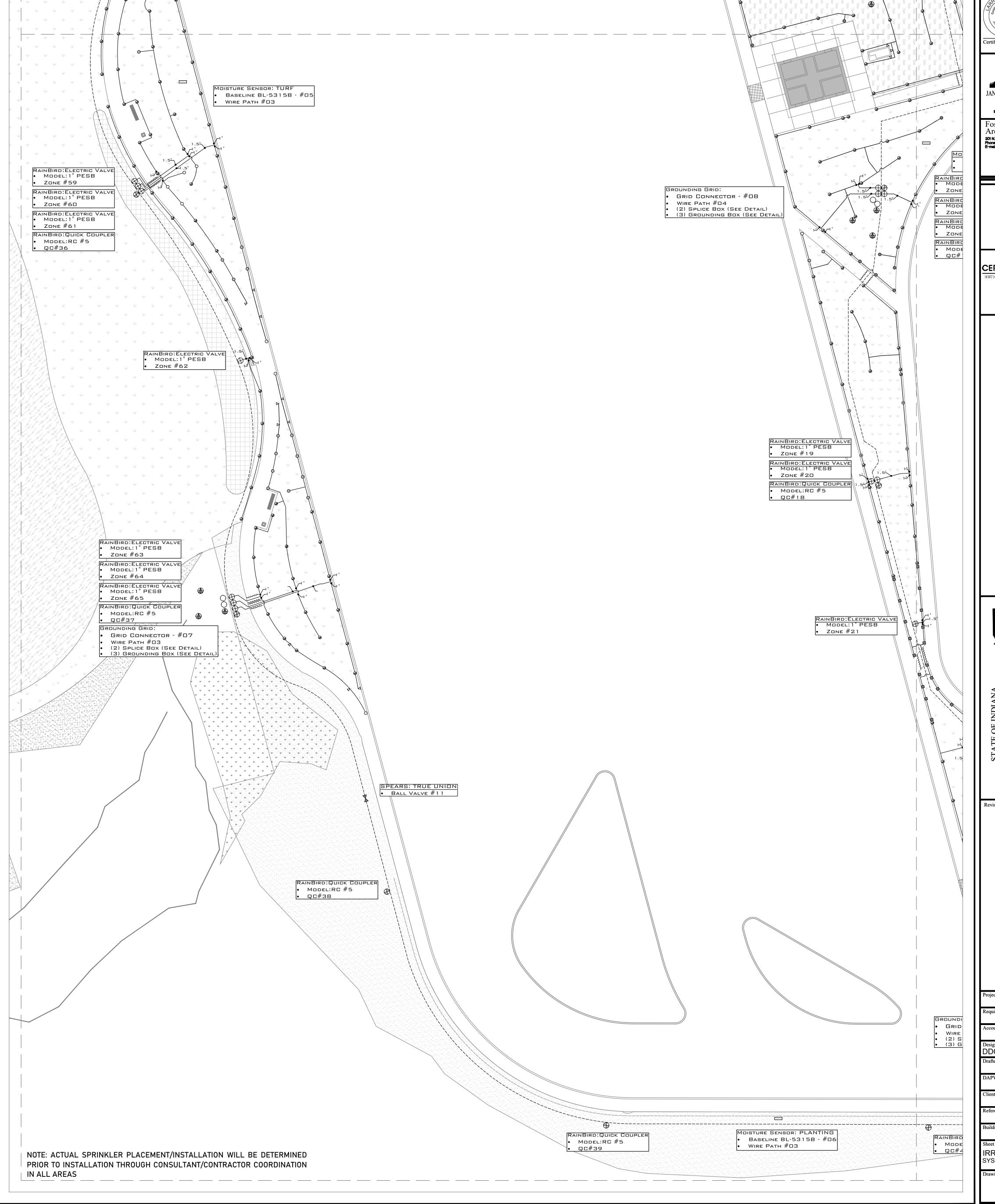
IRRIGATION SYSTEMS & INFRASTRUCTUR


Drawing Number: IR.101



SCALE: 1" = 20'









9120 Harrison Park Court Indianapolis, Indiana 46216
Businese (317) 254-9886 Fax (317) 259-8202

Fosse & Associates
Architects, Inc.
201 N.W. Fourth St. Sulte 100 - Evansville, IN 47708
Phone: (812) 424-3516 - Fax: (812) 424-3517
E-mail: fosses-fosse-arch.com



Chicago, IL 60603
T: 312.465.2359
www.ratiodesign.com

30 W Monroe Street, Suite 500

CERTIFIED CONSULTANTS

HORTICULTURAL SUSTAINABILITY & WATER MANAGEMEN

1226 N. PARKER AVENUE

INDIANAPOLIS, INDIANA 46201

(317) 366-7233

WWW.PLANTSOILWATER.COM

o. 65002001-22-059-C1 A

PUBI



PUBLIC WORKS DIVISITATION OF ADMINISITATION OF ADMINISTRATION OF A

Revisions:

ct Number:
65002001-22-059-C1
isition Number:
REST AREA
ount Number:
gner:
Drawing Date:

Drawing Date:
02/16/2023
Drawing Scale:
1"=20'
oproval:

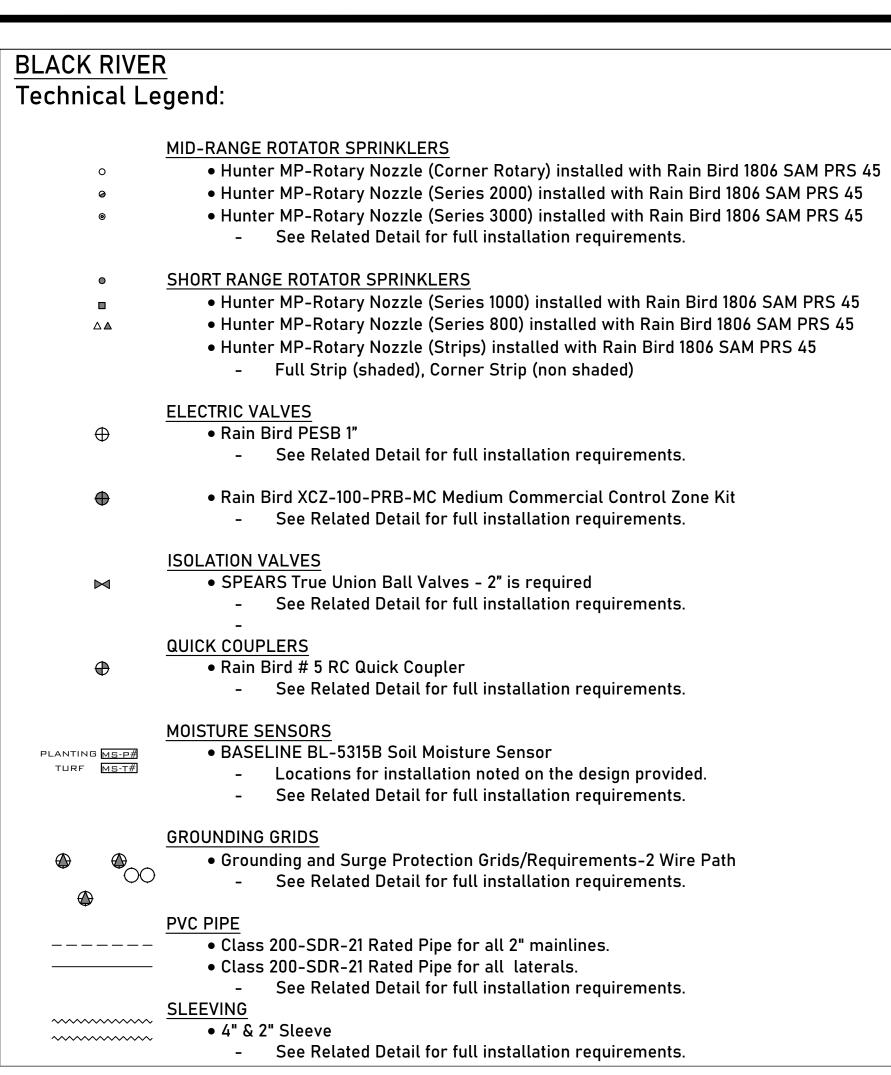
Reference Number:

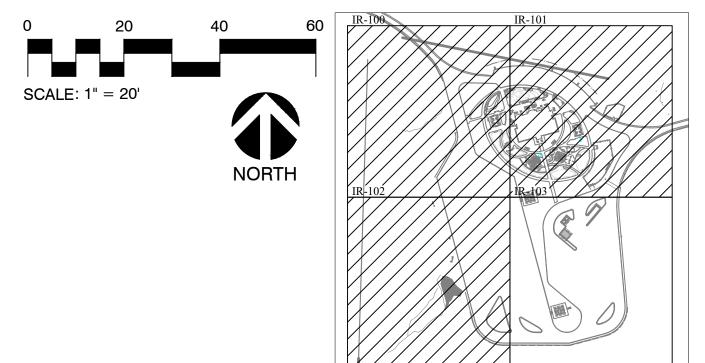
1363

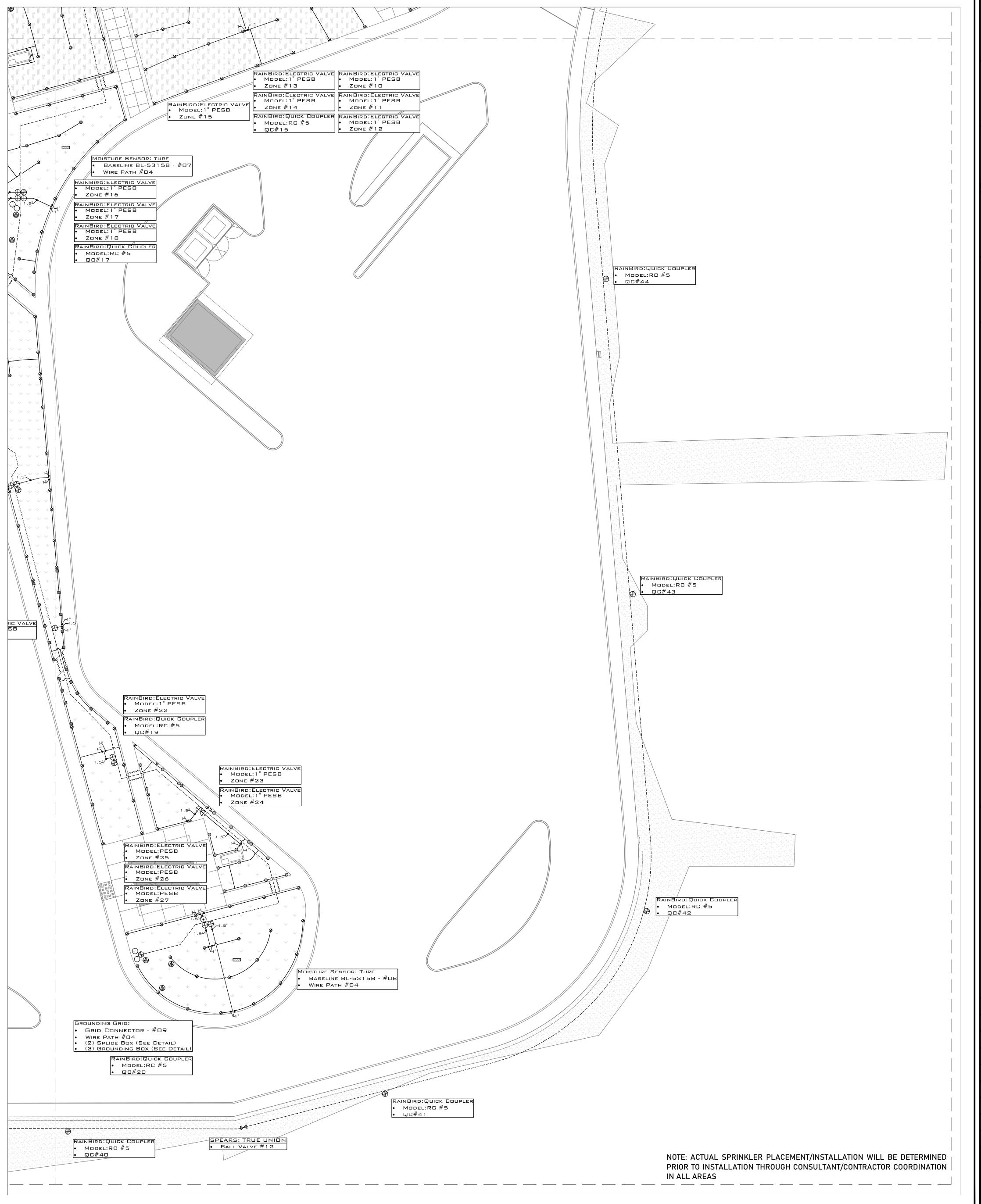
Building Reference:


Sheet Name:
IRRIGATION
SYSTEMS & INFRASTRUCTURE

IR.102

















CERTIFIED CONSULTANTS
HORTICULTURAL SUSTAINABILITY & WATER MANAGEMENT

ERTIFIED CONSULTAN'
RICULTURAL SUSTAINABILITY & WATER MANAGEN
1226 N. PARKER AVENUE
INDIANAPOLIS, INDIANA 46201
(317) 366-7233
WWW.PLANTSOILWATER.COM

3CT NO. 65002001-22-059-C1 3T AREA DIANA

SETATOR AND THE STATE OF THE ST

OF ADMINISTRATION

RKS DIVISION

GOVERNMENT CENTER SOUTH
SHINGTON STREET
JIS, INDIANA 46204

-232-3000

PUBLIC WOR

ct Number:
65002001-22-059-C1
isition Number:
REST AREA
ount Number:

Drawing Date:
C 02/16/2023

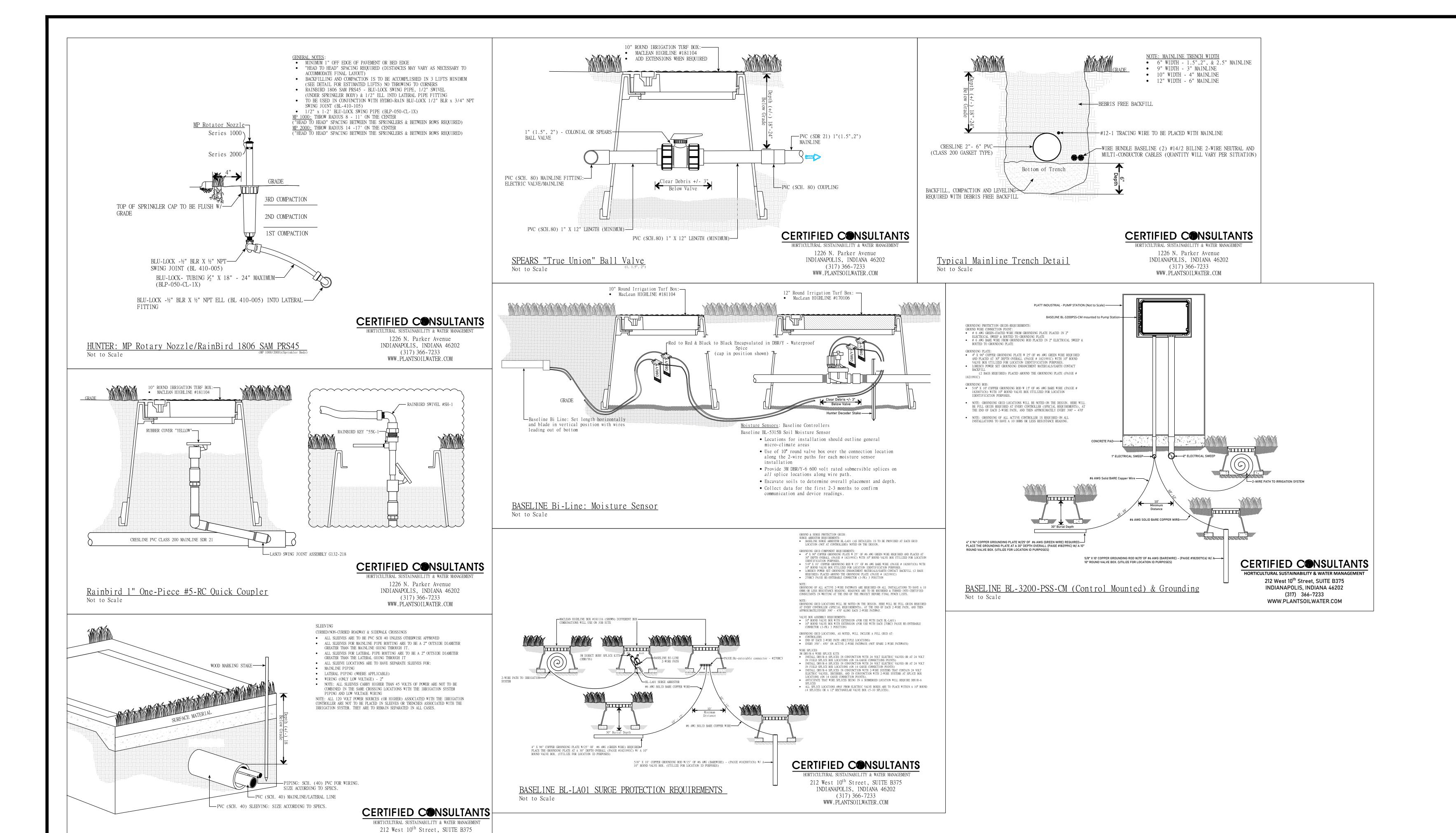
er: Drawing Scale:
1"=20'
W Approval:

oroval:
Number:

Sheet Name:
IRRIGATION
SYSTEMS & INFRASTRUCTUR


IR.103

Orawing Number:



Sleeving Installation Requirements w/ out Curb

INDIANAPOLIS, INDIANA 46202 (317) 366-7233 WWW.PLANTSOILWATER.COM





Fosse & Associates Architects, Inc. 201 N.W. Fourth St. Stuite 100 - Evansville, IN 47708 Phone: (812) 424-3516 - Fax: (812) 424-3517 E-mail: fosse=fosse-arch.com

LANDSCAPE ARCHITECTURE 30 W Monroe Street, Suite 500 Chicago, IL 60603 T: 312.465.2359

CERTIFIED CONSULTANTS HORTICULTURAL SUSTAINABILITY & WATER MANAGER 1226 N. PARKER AVENUE

www.ratiodesign.com

INDIANAPOLIS, INDIANA 46201 WWW.PLANTSOILWATER.COM



WORKS DIVISION

WORKS DIVISION

WIANA GOVERNMENT CENTER SOUTH
EST WASHINGTON STREET
ANAPOLIS, INDIANA 46204
317-232-3000 DEPARTMEJ PUBLIC V

65002001-22-059-C1 **REST AREA** 

Sheet Name: IRRIGATION SYSTEMS & INFRASTRUCTUR DETAILS

IR.104


#### **GENERAL NOTES | SITE SOILS PLANS:**

- 1. WORK SHOWN ON THE DRAWINGS SHALL BE BASE BID UNLESS SPECIFICALLY NOTED TO BE BY ALTERNATE BID.
- 2. COORDINATE WORK WITH OTHER DESIGN DISCIPLINES.
- 3. PARTICIPATE IN THE PRE-INSTALLATION CONFERENCE FOR THE PLANTING SCOPE OF WORK, ACCORDING TO THE PROJECT SPECIFICATIONS, PRIOR TO COMMENCEMENT.
- 4. EXISTING AND PROPOSED UTILITIES THAT ARE SHOWN ARE FOR REFERENCE ONLY. REFER TO THE SITE SURVEY FOR EXISTING UTILITIES AND VERIFY ALL IN THE FIELD. REFER TO AND COORDINATE WITH DRAWINGS PREPARED BY OTHER DESIGN DISCIPLINES FOR PROPOSED ALL PROPOSED UTILITIES.
- 5. MATCH GRAPHIC REPRESENTATION SHOWN UNLESS NOTED OR DIMENSIONED OTHERWISE.
- 6. COMMENCEMENT OF SOILS PLACEMENT SCOPE CONSTITUTES ACCEPTANCE OF SITE CONDITIONS. ENSURE THAT NECESSARY AND SPECIFIED SUBGRADE CONDITIONS HAVE BEEN ACHIEVED PRIOR TO PLACEMENT OF SOILS, INCLUDING POSITIVE DRAINAGE AND INFILTRATION OF PRECIPITATION.
- 7. PROVIDE MINIMUM SOIL DEPTHS AS SHOWN IN LEGEND. PLACE SOIL IN 6" MAXIMUM LIFTS AND COMPACT LIGHTLY (SEE SPECIFICATION SECTION 329119 FOR COMPACTION RATES). PERFORM PERCOLATION TESTS AT EACH LIFT TO ENSURE ADEQUATE DRAINAGE.
- 8. ALL SOIL PLACEMENT AND PREPARATION IN CRITICAL ROOT ZONES IDENTIFIED ON PLANS IS TO BE OVERSEEN BY A REGISTERED ARBORIST.
- INSTALL SOIL TO AN ELEVATION THAT ASSUMES A MINIMUM OF 2" ORGANIC MULCH WILL BE PROVIDED IN ALL PLANTING BEDS (NON-LAWN AREAS).
- 10. REFER TO SPECIFICATION SECTION 329113 SOIL PREPARATION FOR ADDITIONAL INFORMATION.

#### SOILS SCHEDULE L-502

	TURFGRASS SOIL	13,383 sf
	DRY POND SOIL	23,582 sf
	TREES + TURFGRASS SOIL	4,455 sf
	SHRUBS SOIL -	909 sf
	EROSION CONTROL / WOODLAND MIX SOIL	30,738 sf
	PERENNIALS SOIL	6,228 sf
	ORNAMENTAL GRASS + PERENNIAL MIX SOIL	30,305 sf
 	TREES + SHRUBS/GRASSES/PERENNIALS SOIL	944 sf

NOTE: REF: SPEC SECTION 329113 FOR PLANTING SOIL DEPTHS AND ADDITIONAL REQUIREMENTS









S PROJECT NO. 84003001-22-058-C1
REST AREA
INDIANA



TIMENT OF ADMINISTRATION

IC WORKS DIVISION

67, INDIANA GOVERNMENT CENTER SOUTH

12 WEST WASHINGTON STREET

NOTANA DOLLS INDIANA 46200

Pevisions:

Number:

84003001-22-058-C1
tion Number:

REST AREA
t Number:

Account Number:

Designer: Drawing Date: 2023/02/23

Drafter: Drawing Scale:

Drafter:
DAPW Approval:

Client Approval:

eference Number: 136

Sheet Name:
SOIL PLACEMENT PLAN

#### **GENERAL NOTES | SITE SOILS PLANS:**

- 1. WORK SHOWN ON THE DRAWINGS SHALL BE BASE BID UNLESS SPECIFICALLY NOTED TO BE BY ALTERNATE BID.
- 2. COORDINATE WORK WITH OTHER DESIGN DISCIPLINES.
- 3. PARTICIPATE IN THE PRE-INSTALLATION CONFERENCE FOR THE PLANTING SCOPE OF WORK, ACCORDING TO THE PROJECT SPECIFICATIONS, PRIOR TO COMMENCEMENT.
- 4. EXISTING AND PROPOSED UTILITIES THAT ARE SHOWN ARE FOR REFERENCE ONLY. REFER TO THE SITE SURVEY FOR EXISTING UTILITIES AND VERIFY ALL IN THE FIELD. REFER TO AND COORDINATE WITH DRAWINGS PREPARED BY OTHER DESIGN DISCIPLINES FOR PROPOSED ALL PROPOSED UTILITIES.
- 5. MATCH GRAPHIC REPRESENTATION SHOWN UNLESS NOTED OR DIMENSIONED OTHERWISE.
- 6. COMMENCEMENT OF SOILS PLACEMENT SCOPE CONSTITUTES ACCEPTANCE OF SITE CONDITIONS. ENSURE THAT NECESSARY AND SPECIFIED SUBGRADE CONDITIONS HAVE BEEN ACHIEVED PRIOR TO PLACEMENT OF SOILS, INCLUDING POSITIVE DRAINAGE AND INFILTRATION OF PRECIPITATION.
- 7. PROVIDE MINIMUM SOIL DEPTHS AS SHOWN IN LEGEND. PLACE SOIL IN 6" MAXIMUM LIFTS AND COMPACT LIGHTLY (SEE SPECIFICATION SECTION 329119 FOR COMPACTION RATES). PERFORM PERCOLATION TESTS AT EACH LIFT TO ENSURE ADEQUATE DRAINAGE.
- 8. ALL SOIL PLACEMENT AND PREPARATION IN CRITICAL ROOT ZONES IDENTIFIED ON PLANS IS TO BE OVERSEEN BY A REGISTERED ARBORIST.
- INSTALL SOIL TO AN ELEVATION THAT ASSUMES A MINIMUM OF 2" ORGANIC MULCH WILL BE PROVIDED IN ALL PLANTING BEDS (NON-LAWN AREAS).
- 10. REFER TO SPECIFICATION SECTION 329113 SOIL PREPARATION FOR ADDITIONAL INFORMATION.


#### SOILS SCHEDULE L-503

TURFGRASS SOIL -	22,347 sf
DRY POND SOIL	5,476 sf
TREES + TURFGRASS SOIL	43,366 sf
SHRUBS SOIL -	2,303 sf
EROSION CONTROL / WOODLAND MIX SOIL	28,895 sf
PERENNIALS SOIL -	17,275 sf
ORNAMENTAL GRASS + PERENNIAL MIX SOIL -	42,129 sf
 TREES + SHRUBS/GRASSES/PERENNIALS SOIL	16,482 sf

REF: SPEC SECTION 329113 FOR PLANTING SOIL DEPTHS AND ADDITIONAL REQUIREMENTS









8-C1

REST AREA
INDIANA



IMENT OF ADMINISTRATION

IC WORKS DIVISION

7, INDIANA GOVERNMENT CENTER SOUTH
WEST WASHINGTON STREET

Revisions:

Project Number:

84003001-22-058-C1
Requisition Number:

REST AREA

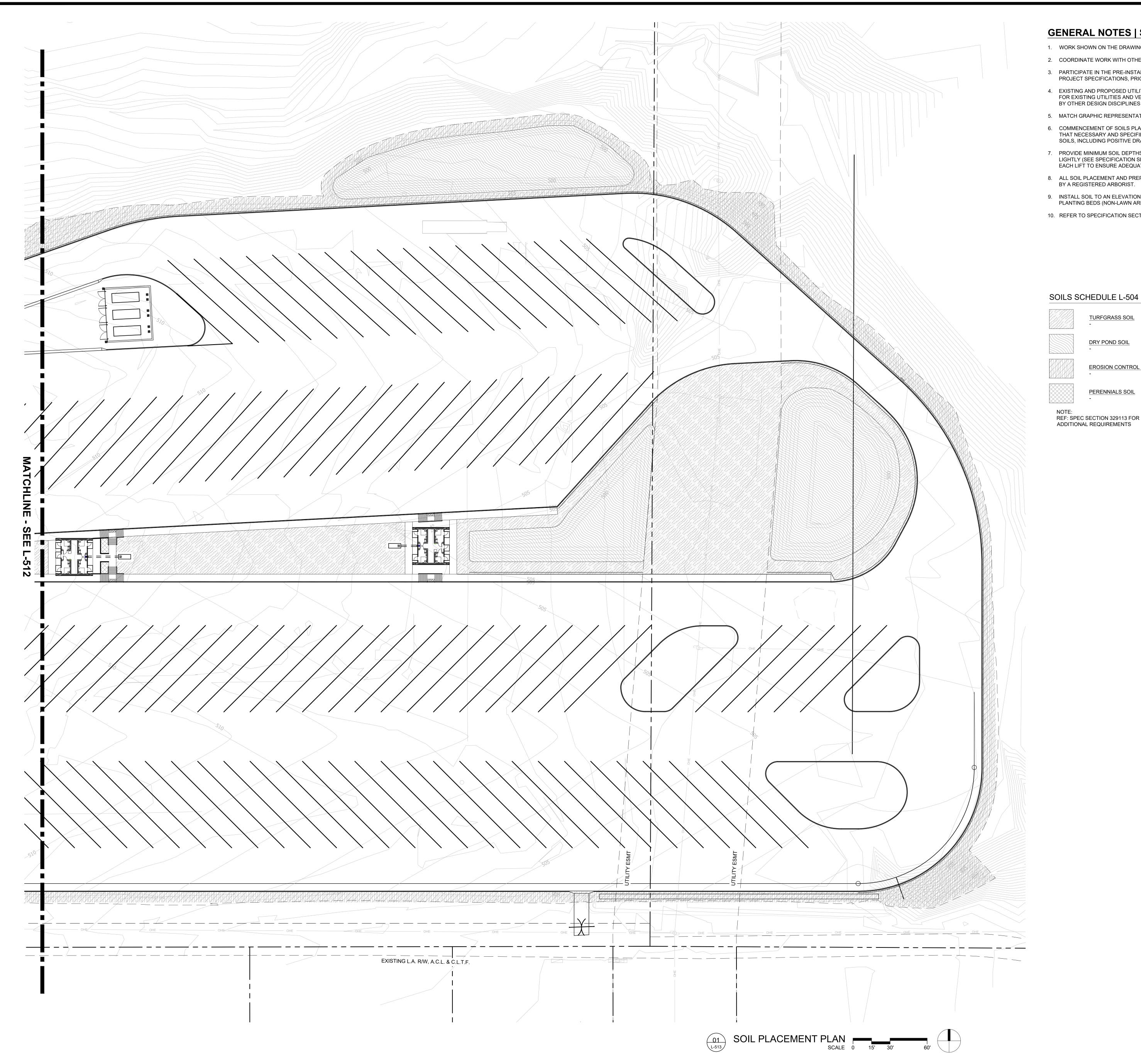
Account Number:

Designer:
RATIO
Drawing Date:
2023/02/23
Drafter:
Drawing Scale:

PW Approval:

Reference Number:

Sheet Name:
SOIL PLACEMENT PLAN



#### **GENERAL NOTES | SITE SOILS PLANS:**

- 1. WORK SHOWN ON THE DRAWINGS SHALL BE BASE BID UNLESS SPECIFICALLY NOTED TO BE BY ALTERNATE BID.
- 2. COORDINATE WORK WITH OTHER DESIGN DISCIPLINES.
- 3. PARTICIPATE IN THE PRE-INSTALLATION CONFERENCE FOR THE PLANTING SCOPE OF WORK, ACCORDING TO THE PROJECT SPECIFICATIONS, PRIOR TO COMMENCEMENT.
- 4. EXISTING AND PROPOSED UTILITIES THAT ARE SHOWN ARE FOR REFERENCE ONLY. REFER TO THE SITE SURVEY FOR EXISTING UTILITIES AND VERIFY ALL IN THE FIELD. REFER TO AND COORDINATE WITH DRAWINGS PREPARED BY OTHER DESIGN DISCIPLINES FOR PROPOSED ALL PROPOSED UTILITIES.
- 5. MATCH GRAPHIC REPRESENTATION SHOWN UNLESS NOTED OR DIMENSIONED OTHERWISE.
- 6. COMMENCEMENT OF SOILS PLACEMENT SCOPE CONSTITUTES ACCEPTANCE OF SITE CONDITIONS. ENSURE THAT NECESSARY AND SPECIFIED SUBGRADE CONDITIONS HAVE BEEN ACHIEVED PRIOR TO PLACEMENT OF SOILS, INCLUDING POSITIVE DRAINAGE AND INFILTRATION OF PRECIPITATION.
- 7. PROVIDE MINIMUM SOIL DEPTHS AS SHOWN IN LEGEND. PLACE SOIL IN 6" MAXIMUM LIFTS AND COMPACT LIGHTLY (SEE SPECIFICATION SECTION 329119 FOR COMPACTION RATES). PERFORM PERCOLATION TESTS AT EACH LIFT TO ENSURE ADEQUATE DRAINAGE.
- 8. ALL SOIL PLACEMENT AND PREPARATION IN CRITICAL ROOT ZONES IDENTIFIED ON PLANS IS TO BE OVERSEEN BY A REGISTERED ARBORIST.
- 9. INSTALL SOIL TO AN ELEVATION THAT ASSUMES A MINIMUM OF 2" ORGANIC MULCH WILL BE PROVIDED IN ALL PLANTING BEDS (NON-LAWN AREAS).
- 10. REFER TO SPECIFICATION SECTION 329113 SOIL PREPARATION FOR ADDITIONAL INFORMATION.

TURFGRASS SOIL 33,717 sf DRY POND SOIL 28,812 sf EROSION CONTROL / WOODLAND MIX SOIL 24,697 sf 135 sf PERENNIALS SOIL

REF: SPEC SECTION 329113 FOR PLANTING SOIL DEPTHS AND ADDITIONAL REQUIREMENTS







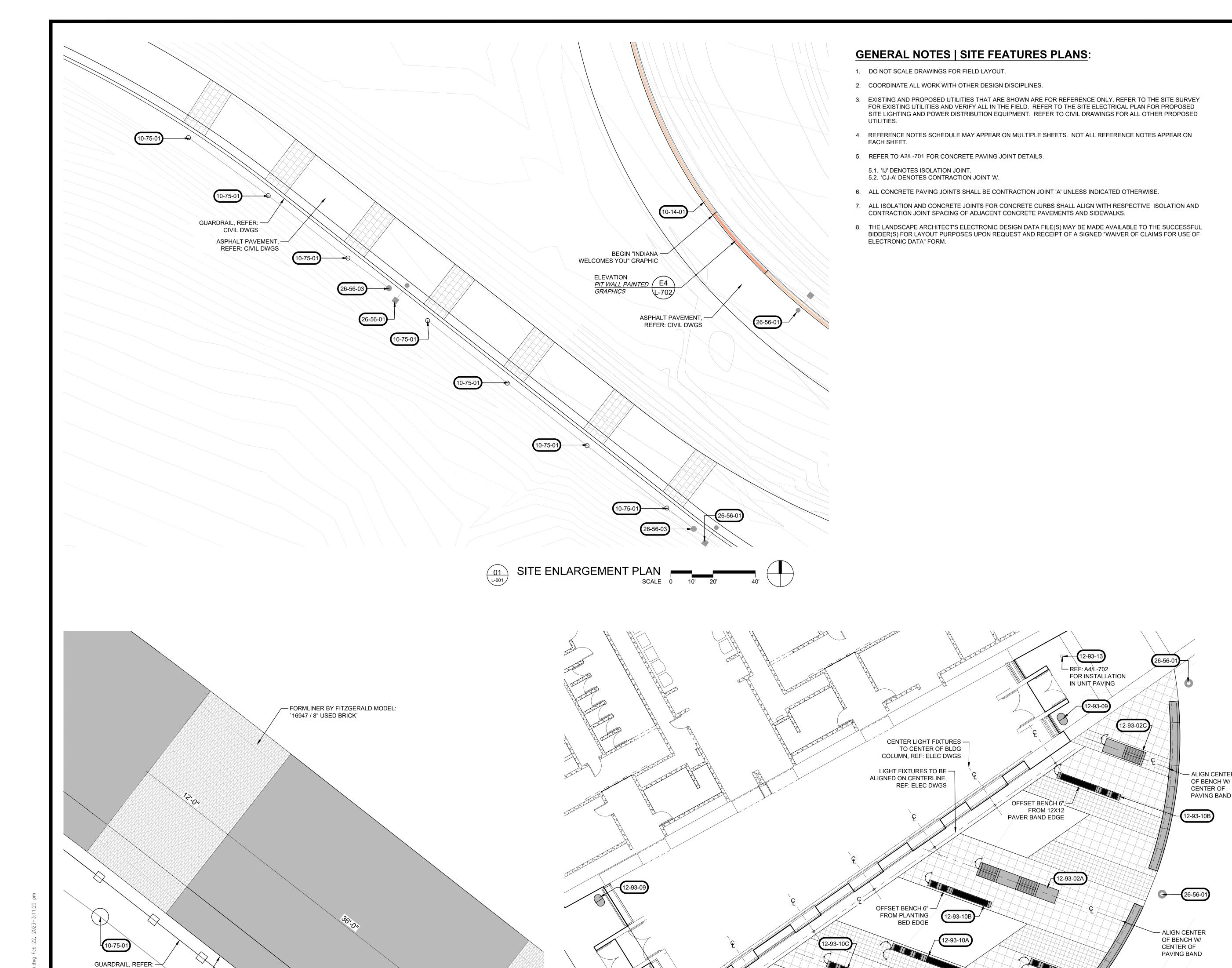






84003001-22-058-C1

SOIL PLACEMENT PLAN



12-93-13

26-56-01

REF: A4/L-702
FOR INSTALLATION IN UNIT PAVING

12-93-02B

ALIGN CENTER OF BENCH W/ CENTER OF PAVING BAND

26-56-01

SITE ENLARGEMENT PLAN SCALE 0 5' 10' 20'

- ALIGN CENTER OF BENCH W/ CENTER OF PAVING BAND


CIVIL DWGS


EDGE OF ASPHALT PAVEMENT,

REFER: CIVIL DWGS

	CAST-IN-PLACE CONCRETE	
CODE 03-30-01	DESCRIPTION  CIP CONCRETE SEAT WALL	DETAIL E1/L-70
03-30-01	OII CONORLIE SEAT WALL	
CODE	PRECAST ARCHITECTURAL CONCRETE  DESCRIPTION	DETAIL
03-45-02	PRECAST CONCRETE SEAT WALL (02)	D1/L-70
0005	SIGNAGE	DETAIL
CODE 10-14-01	DESCRIPTION PIT WALL PAINTED GRAPHICS, REF: CIVIL PLANS FOR CONCRETE WALL	DETAIL E4/L-70
	FLAGPOLES	
CODE 10-75-01	DESCRIPTION FLAGPOLE, 25`H, ALUMINUM TAPERED IN-GROUND	DETAIL A1/L-70
	SCULPTURES	
CODE	DESCRIPTION	DETAIL
12-14-03 12-14-05	WINNERS WALK INTERPRETIVE SIGNAGE AND INSTALLATION, BY OTHERS WAYFINDING SIGN	E6/L-70
	SITE FURNISHINGS	
CODE	DESCRIPTION  DIATEORM SEATING CONFIGURATION (A)	DETAIL
12-93-02A	PLATFORM SEATING CONFIGURATION (A):  (2) `SOL-SBL-150-PC` SOLID SEAT BLOCK W/ `SOL-SBL-SEAT-120` WOOD TOP AND `SOL-L-SBL-SBR-120` BACKREST  (1) `SOL-SBL-150-PC-EXT` SOLID SEAT BLOCK EXTENDER  (1) `SOL-SBL-150-PC-EXT` SOLID SEAT BLOCK	C3/L-7
	SOLID SEAT BLOCKS BY STREETLIFE, POWDER COATED STEEL FRAME, COLOR TBD, HARDWOOD SLATS	
12-93-02B	PLATFORM SEATING CONFIGURATION (B):  (1) `SOL-SBL-150-PC` SOLID SEAT BLOCK W/ `SOL-SBL-SEAT-120` WOOD TOP AND `SOL-L-SBL-SBR-120` BACKREST (2) `SOL-SBL-150-PC` SOLID SEAT BLOCK	C3/L-70
	SOLID SEAT BLOCKS BY STREETLIFE, POWDER COATED STEEL FRAME, COLOR TBD, HARDWOOD SLATS  PLATFORM SEATING CONFIGURATION (C):	
12-93-02C	(1) `SOL-SBL-150-PC` SOLID SEAT BLOCK W/ `SOL-SBL-SEAT-120` WOOD TOP AND `SOL-L-SBL-SBR-120` BACKREST (1) `SOL-SBL-150-PC` SOLID SEAT BLOCK SOLID SEAT BLOCK SOLID SEAT BLOCK SOLID SEAT BLOCK BY STREETLIFE, POWDER COATED STEEL FRAME, COLOR TBD,	C3/L-70
12-93-03	HARDWOOD SLATS  PICNIC TABLE, 'HOPPER AA' W/ FLOOR FASTENERS BY EXTREMIS, 240 CM LENGTH, POWDER COATED ALUMINUM, COLOR TBD, SURFACE MOUNTED (REFER TO MFR. GUIDELINES)	
12-93-05	`440SM` HI-LO ADA OUTDOOR FOUNTAIN W/ JUG FILLER BY MOST DEPENDABLE FOUNTAINS, FREEZE RESISTANT OPTION, CHROME FINISH, REFER TO MFR FOR INSTALLATION RECOMMENDATIONS	C7/L-70
12-93-07	CUSTOM SOLID TERRACE CURVED BY STREETLIFE, POWDER COATED STEEL FRAME, COLOR TBD, HARDWOOD SLATS	E1/L-70
12-93-09	`SLTNO-230S` TONYO LITTER RECEPTACLE BY FORMS+SURFACES, 60-GALLON CAPACITY, W/ RAIN HAT, SILVER TEXTURE FINISH, `WARP` PERFORATION PATTERN, SURFACE MOUNTED	
12-93-10A	MODULAR SEATING CONFIGURATION (A): (5) `SINUS LSN110` BY MMCITE (1) `SINUS LSN 130` BY MMCITE  POWDER COATED STEEL, COLOR TBD	C3/L-7
12-93-10B	MODULAR SEATING CONFIGURATION (B): (2) 'SINUS LSN110' BY MMCITE (1) 'SINUS LSN 130' BY MMCITE	C3/L-7
12-93-10C 12-93-13	POWDER COATED STEEL, COLOR TBD  MODULAR SEATING CONFIGURATION (C): (3) 'SINUS LSN110' BY MMCITE, POWDER COATED STEEL, COLOR TBD  AUTOMATIC DOOR SWITCH, REF: ARCH DWGS	C3/L-7
12-93-14	ACCESSIBLE PICNIC TABLE, `HOPPER COMBO AA` (SINGLE BENCH) W/ FLOOR FASTENERS BY EXTREMIS, 240 CM LENGTH, POWDER COATED ALUMINUM, COLOR TBD, SURFACE MOUNTED (REFER TO MFR. GUIDELINES)	
	FABRICATED ENGINEERED STRUCTURES	
CODE 13-34-01	DESCRIPTION STEEL SHADE STRUCTURE, INSTALLED ON PAVING	DETAII
13-34-01		A I/L-1
CODE	EXTERIOR LIGHTING DESCRIPTION	DETAI
26-56-01 26-56-03	LIGHT POLE, REF: ELEC DWGS HANDHOLE COVER, REF: ELEC DWGS	D7/L-7
-	CURBS, GUTTERS, SIDEWALKS, AND DRIVEWAYS	
CODE	DESCRIPTION	DETAIL
32-16-01	, REF: SPEC SECTION 116800 FOR ALL EQUIP.	F1/L-70
CODE	SITE EQUIPMENT AND STRUCTURES  DESCRIPTION	DETAII
32-28-01 32-28-02	PLAYGROUND EQUIPMENT, 'DNA TOWER XL.04' BY BERLINER  PLAYGROUND EQUIPMENT, 'SUPERNOVA' BY KOMPAN	
32-28-02	PLAYGROUND EQUIPMENT, 'SWINGO 2.4' BY BERLINER W/ (1) STANDARD SWING SEAT AND (1) ACCESSIBLE SWING SEAT (ZZXX0892) BY PLAYWORLD, OWNER TO	
32-28-04	KEEP SPARE STANDARD SEAT  ADULT FITNESS EQUIPMENT, `CROSS TRAINER` (NO TOUCHSCREEN) BY KOMPAN	
0Z-20-0 <del>-</del>	PLAYGROUND EQUIPMENT, 'HULA-LOOP .01' BY BERLINER  PLAYGROUND EQUIPMENT, 'TIPI CAROUSEL' W/ TOP BRACE BY KOMPAN	
32-28-05	AND AND A SECOND RELIGIOUS CONTRACTOR AND	
	ADULT FITNESS EQUIPMENT, 'CITY BIKE' (NO TOUCHSCREEN) BY KOMPAN	
32-28-05 32-28-06 32-28-07 32-28-08	ADULT FITNESS EQUIPMENT, `CITY BIKE` (NO TOUCHSCREEN) BY KOMPAN PLAYGROUND EQUIPMENT, RACE CAR SPRINGER (ZZXX0555) BY PLAYWORLD	
32-28-05 32-28-06 32-28-07 32-28-08 32-28-09	ADULT FITNESS EQUIPMENT, `CITY BIKE` (NO TOUCHSCREEN) BY KOMPAN  PLAYGROUND EQUIPMENT, RACE CAR SPRINGER (ZZXX0555) BY PLAYWORLD  PLAYGROUND EQUIPMENT, `RHOMBUS` BY KOMPAN  PLAYGROUND EQUIPMENT, `DOUBLE ZIPLINE, FLAT SPACE` W/ (2) TWO ZIPLINE	
32-28-05 32-28-06 32-28-07 32-28-08	ADULT FITNESS EQUIPMENT, `CITY BIKE` (NO TOUCHSCREEN) BY KOMPAN PLAYGROUND EQUIPMENT, RACE CAR SPRINGER (ZZXX0555) BY PLAYWORLD PLAYGROUND EQUIPMENT, `RHOMBUS` BY KOMPAN	
32-28-05 32-28-06 32-28-07 32-28-08 32-28-09 32-28-10	ADULT FITNESS EQUIPMENT, `CITY BIKE` (NO TOUCHSCREEN) BY KOMPAN  PLAYGROUND EQUIPMENT, RACE CAR SPRINGER (ZZXX0555) BY PLAYWORLD  PLAYGROUND EQUIPMENT, `RHOMBUS` BY KOMPAN  PLAYGROUND EQUIPMENT, `DOUBLE ZIPLINE, FLAT SPACE` W/ (2) TWO ZIPLINE START PLATFORMS BY KOMPAN	
32-28-05 32-28-06 32-28-07 32-28-08 32-28-09 32-28-10	ADULT FITNESS EQUIPMENT, `CITY BIKE` (NO TOUCHSCREEN) BY KOMPAN  PLAYGROUND EQUIPMENT, RACE CAR SPRINGER (ZZXX0555) BY PLAYWORLD  PLAYGROUND EQUIPMENT, `RHOMBUS` BY KOMPAN  PLAYGROUND EQUIPMENT, `DOUBLE ZIPLINE, FLAT SPACE` W/ (2) TWO ZIPLINE START PLATFORMS BY KOMPAN  PLAYGROUND EQUIPMENT, `TIGHTROPE` BY GORIC  RIGID PAVING  DESCRIPTION  DECORATIVE STAMPED CONRETE BAND, FORMLINER BY FITZGERALD MODEL: `16947	DETAIL
32-28-05 32-28-06 32-28-07 32-28-08 32-28-09 32-28-10 32-28-11	ADULT FITNESS EQUIPMENT, `CITY BIKE` (NO TOUCHSCREEN) BY KOMPAN  PLAYGROUND EQUIPMENT, RACE CAR SPRINGER (ZZXX0555) BY PLAYWORLD  PLAYGROUND EQUIPMENT, `RHOMBUS` BY KOMPAN  PLAYGROUND EQUIPMENT, `DOUBLE ZIPLINE, FLAT SPACE` W/ (2) TWO ZIPLINE START PLATFORMS BY KOMPAN  PLAYGROUND EQUIPMENT, `TIGHTROPE` BY GORIC  RIGID PAVING  DESCRIPTION	DETAIL
32-28-05 32-28-06 32-28-07 32-28-08 32-28-09 32-28-10 32-28-11	ADULT FITNESS EQUIPMENT, `CITY BIKE` (NO TOUCHSCREEN) BY KOMPAN  PLAYGROUND EQUIPMENT, RACE CAR SPRINGER (ZZXX0555) BY PLAYWORLD  PLAYGROUND EQUIPMENT, `RHOMBUS` BY KOMPAN  PLAYGROUND EQUIPMENT, `DOUBLE ZIPLINE, FLAT SPACE` W/ (2) TWO ZIPLINE START PLATFORMS BY KOMPAN  PLAYGROUND EQUIPMENT, `TIGHTROPE` BY GORIC  RIGID PAVING  DESCRIPTION  DECORATIVE STAMPED CONRETE BAND, FORMLINER BY FITZGERALD MODEL: `16947	
32-28-05 32-28-06 32-28-07 32-28-08 32-28-09 32-28-10 32-28-11	ADULT FITNESS EQUIPMENT, `CITY BIKE` (NO TOUCHSCREEN) BY KOMPAN  PLAYGROUND EQUIPMENT, RACE CAR SPRINGER (ZZXX0555) BY PLAYWORLD  PLAYGROUND EQUIPMENT, `RHOMBUS` BY KOMPAN  PLAYGROUND EQUIPMENT, `DOUBLE ZIPLINE, FLAT SPACE` W/ (2) TWO ZIPLINE START PLATFORMS BY KOMPAN  PLAYGROUND EQUIPMENT, `TIGHTROPE` BY GORIC  RIGID PAVING  DESCRIPTION  DECORATIVE STAMPED CONRETE BAND, FORMLINER BY FITZGERALD MODEL: `16947  / 8" USED BRICK`	DETAIL
32-28-05 32-28-06 32-28-07 32-28-08 32-28-09 32-28-10 32-28-11 SYMBOL	ADULT FITNESS EQUIPMENT, 'CITY BIKE' (NO TOUCHSCREEN) BY KOMPAN PLAYGROUND EQUIPMENT, RACE CAR SPRINGER (ZZXX0555) BY PLAYWORLD PLAYGROUND EQUIPMENT, 'RHOMBUS' BY KOMPAN PLAYGROUND EQUIPMENT, 'DOUBLE ZIPLINE, FLAT SPACE' W/ (2) TWO ZIPLINE START PLATFORMS BY KOMPAN PLAYGROUND EQUIPMENT, 'TIGHTROPE' BY GORIC  RIGID PAVING DESCRIPTION DECORATIVE STAMPED CONRETE BAND, FORMLINER BY FITZGERALD MODEL: '16947/8" USED BRICK'  UNIT PAVING DESCRIPTION CAST CONCRETE PAVERS, BITUMINOUS SETTING BED  AGGREGATE SURFACING	DETAII A5/L-7
32-28-05 32-28-06 32-28-07 32-28-08 32-28-09 32-28-10 32-28-11	ADULT FITNESS EQUIPMENT, 'CITY BIKE' (NO TOUCHSCREEN) BY KOMPAN  PLAYGROUND EQUIPMENT, RACE CAR SPRINGER (ZZXX0555) BY PLAYWORLD  PLAYGROUND EQUIPMENT, 'RHOMBUS' BY KOMPAN  PLAYGROUND EQUIPMENT, 'DOUBLE ZIPLINE, FLAT SPACE' W/ (2) TWO ZIPLINE START PLATFORMS BY KOMPAN  PLAYGROUND EQUIPMENT, 'TIGHTROPE' BY GORIC  RIGID PAVING  DESCRIPTION  DECORATIVE STAMPED CONRETE BAND, FORMLINER BY FITZGERALD MODEL: '16947 / 8" USED BRICK'  UNIT PAVING  DESCRIPTION  CAST CONCRETE PAVERS, BITUMINOUS SETTING BED  AGGREGATE SURFACING  DESCRIPTION  DECORATIVE GRAVEL, DARK GRAY, SIZED 1-1/4" TO 3/8"	DETAII A5/L-7
32-28-05 32-28-06 32-28-07 32-28-08 32-28-09 32-28-10 32-28-11 SYMBOL	ADULT FITNESS EQUIPMENT, 'CITY BIKE' (NO TOUCHSCREEN) BY KOMPAN PLAYGROUND EQUIPMENT, RACE CAR SPRINGER (ZZXX0555) BY PLAYWORLD PLAYGROUND EQUIPMENT, 'RHOMBUS' BY KOMPAN PLAYGROUND EQUIPMENT, 'DOUBLE ZIPLINE, FLAT SPACE' W/ (2) TWO ZIPLINE START PLATFORMS BY KOMPAN PLAYGROUND EQUIPMENT, 'TIGHTROPE' BY GORIC  RIGID PAVING DESCRIPTION DECORATIVE STAMPED CONRETE BAND, FORMLINER BY FITZGERALD MODEL: '16947 / /8" USED BRICK'  UNIT PAVING DESCRIPTION CAST CONCRETE PAVERS, BITUMINOUS SETTING BED  AGGREGATE SURFACING DESCRIPTION DECORATIVE GRAVEL, DARK GRAY, SIZED 1-1/4" TO 3/8"  ATHLETIC AND RECREATIONAL SURFACING DESCRIPTION	DETAIL A5/L-70 DETAIL D4/L-70
32-28-05 32-28-06 32-28-07 32-28-08 32-28-09 32-28-10 32-28-11  SYMBOL  SYMBOL	ADULT FITNESS EQUIPMENT, 'CITY BIKE' (NO TOUCHSCREEN) BY KOMPAN PLAYGROUND EQUIPMENT, RACE CAR SPRINGER (ZZXX0555) BY PLAYWORLD PLAYGROUND EQUIPMENT, 'RHOMBUS' BY KOMPAN PLAYGROUND EQUIPMENT, 'DOUBLE ZIPLINE, FLAT SPACE' W/ (2) TWO ZIPLINE START PLATFORMS BY KOMPAN PLAYGROUND EQUIPMENT, 'TIGHTROPE' BY GORIC  RIGID PAVING DESCRIPTION DECORATIVE STAMPED CONRETE BAND, FORMLINER BY FITZGERALD MODEL: '16947' /8" USED BRICK'  UNIT PAVING DESCRIPTION CAST CONCRETE PAVERS, BITUMINOUS SETTING BED  AGGREGATE SURFACING DESCRIPTION DECORATIVE GRAVEL, DARK GRAY, SIZED 1-1/4" TO 3/8"	DETAIL A5/L-70 DETAIL D4/L-70









**RATIO** LANDSCAPE ARCHITECTURE 101 S Pennsylvania St. Indianapolis, IN 46204 T: 317.633.4040 www.ratiodesign.com



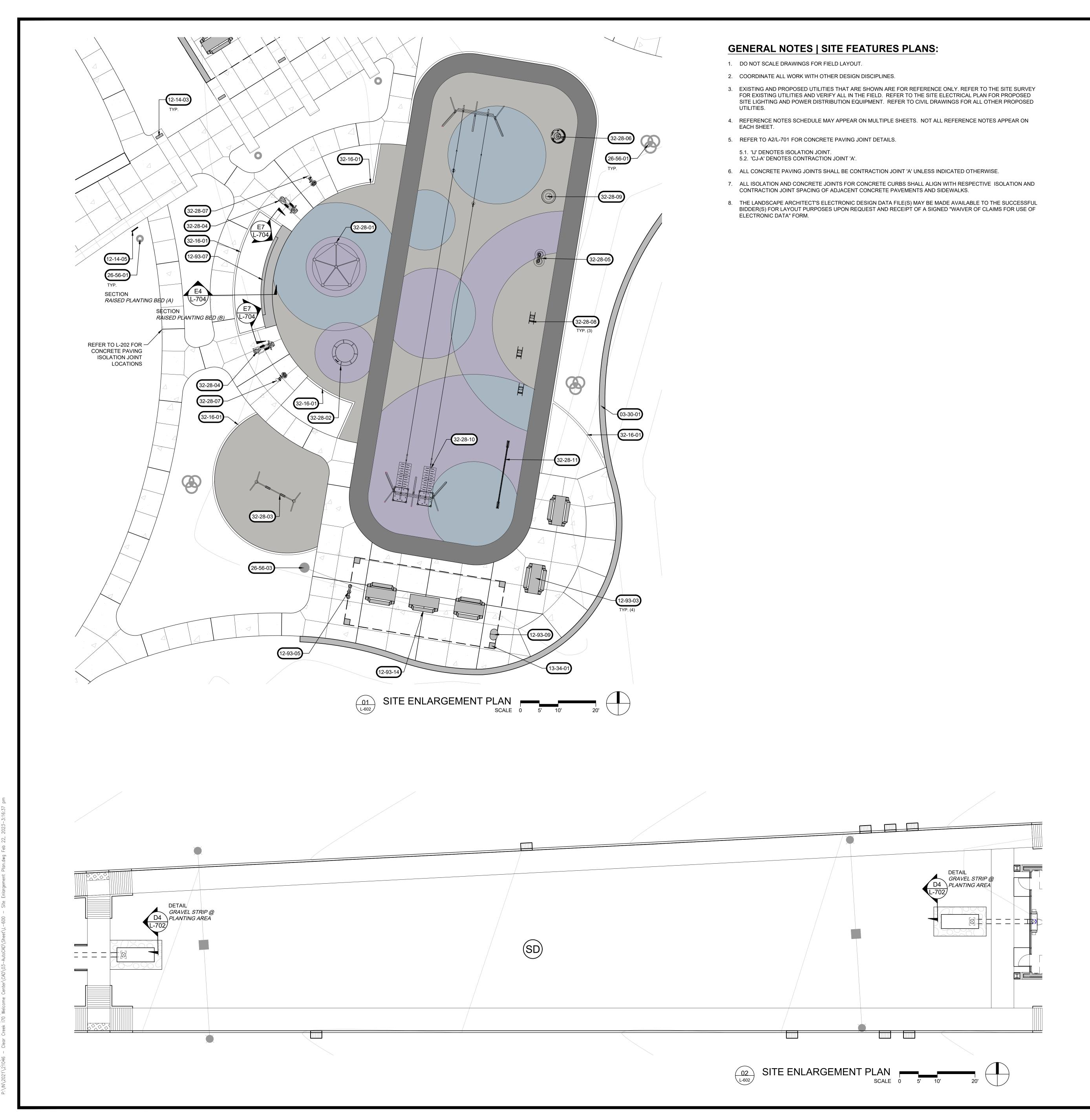
STATE OF INDIANA
DEPARTMENT OF ADMINISTRATION
PUBLIC WORKS DIVISION

84003001-22-058-C1 REST AREA


Designer: Drawing Date: 2023/02/23


Building Reference:

SITE ENLARGEMENT PLAN



	CAST-IN-PLACE CONCRETE	
03-30-01	DESCRIPTION  CIP CONCRETE SEAT WALL	DETAIL E1/L-703
CODE	PRECAST ARCHITECTURAL CONCRETE  DESCRIPTION	DETAIL
03-45-02	PRECAST CONCRETE SEAT WALL (02)	D1/L-704
	SIGNAGE	
CODE	DESCRIPTION	DETAIL
10-14-01	PIT WALL PAINTED GRAPHICS, REF: CIVIL PLANS FOR CONCRETE WALL	E4/L-702
	FLAGPOLES	
CODE	DESCRIPTION	DETAIL
10-75-01	FLAGPOLE, 25`H, ALUMINUM TAPERED IN-GROUND	A1/L-702
	SCULPTURES	
CODE 12-14-03	DESCRIPTION WINNERS WALK INTERPRETIVE SIGNAGE AND INSTALLATION, BY OTHERS	DETAIL E6/L-702
12-14-05	WAYFINDING SIGN	C1/L-702
	OITE ELIDNIQUINOS	
CODE	SITE FURNISHINGS DESCRIPTION	DETAIL
	PLATFORM SEATING CONFIGURATION (A):	
	(2) `SOL-SBL-150-PC` SOLID SEAT BLOCK W/ `SOL-SBL-SEAT-120` WOOD TOP AND `SOL-L-SBL-SBR-120` BACKREST	
12-93-02A	(1) `SOL-SBL-150-PC-EXT` SOLID SEAT BLOCK EXTENDER (1) `SOL-SBL-150-PC-EXT` SOLID SEAT BLOCK	C3/L-703
	SOLID SEAT BLOCKS BY STREETLIFE, POWDER COATED STEEL FRAME, COLOR TBD,	
	HARDWOOD SLATS	
	PLATFORM SEATING CONFIGURATION (B):	
12-93-02B	(1) `SOL-SBL-150-PC` SOLID SEAT BLOCK W/ `SOL-SBL-SEAT-120` WOOD TOP AND `SOL-L-SBL-SBR-120` BACKREST	C3/L-703
,, <b>,_</b> ,	(2) `SOL-SBL-150-PC` SOLID SEAT BLOCK	33.2 100
	SOLID SEAT BLOCKS BY STREETLIFE, POWDER COATED STEEL FRAME, COLOR TBD, HARDWOOD SLATS	
	PLATFORM SEATING CONFIGURATION (C):	
10.00.000	(1) `SOL-SBL-150-PC` SOLID SEAT BLOCK W/ `SOL-SBL-SEAT-120` WOOD TOP AND `SOL-L-SBL-SBR-120` BACKREST	00" 700
12-93-02C	(1) `SOL-SBL-150-PC` SOLID SEAT BLOCK	C3/L-703
	SOLID SEAT BLOCKS BY STREETLIFE, POWDER COATED STEEL FRAME, COLOR TBD, HARDWOOD SLATS	
12-93-03	PICNIC TABLE, 'HOPPER AA' W/ FLOOR FASTENERS BY EXTREMIS, 240 CM LENGTH, POWDER COATED ALUMINUM, COLOR TBD, SURFACE MOUNTED (REFER TO MFR.	
.∠-⊍∪-∪⊍	GUIDELINES)	
12-93-05	`440SM` HI-LO ADA OUTDOOR FOUNTAIN W/ JUG FILLER BY MOST DEPENDABLE FOUNTAINS, FREEZE RESISTANT OPTION, CHROME FINISH, REFER TO MFR FOR	C7/L-702
40.00.07	INSTALLATION RECOMMENDATIONS  CUSTOM SOLID TERRACE CURVED BY STREETLIFE, POWDER COATED STEEL FRAME,	E 4 // E 0 4
12-93-07	COLOR TBD, HARDWOOD SLATS	E1/L-704
12-93-09	`SLTNO-230S` TONYO LITTER RECEPTACLE BY FORMS+SURFACES, 60-GALLON CAPACITY, W/ RAIN HAT, SILVER TEXTURE FINISH, 'WARP' PERFORATION PATTERN, SURFACE MOUNTED	
	MODULAR SEATING CONFIGURATION (A):	
12-93-10A	(5) `SINUS LSN110` BY MMCITE (1) `SINUS LSN 130` BY MMCITE	C3/L-703
	POWDER COATED STEEL, COLOR TBD	
	MODULAR SEATING CONFIGURATION (B): (2) `SINUS LSN110` BY MMCITE	
12-93-10B	(1) 'SINUS LSN 130' BY MMCITE	C3/L-703
	POWDER COATED STEEL, COLOR TBD	
12-93-10C	MODULAR SEATING CONFIGURATION (C): (3) `SINUS LSN110` BY MMCITE, POWDER COATED STEEL, COLOR TBD	C3/L-703
12-93-13	AUTOMATIC DOOR SWITCH, REF: ARCH DWGS  ACCESSIBLE PICNIC TABLE, `HOPPER COMBO AA` (SINGLE BENCH) W/ FLOOR	
12-93-14	FASTENERS BY EXTREMIS, 240 CM LENGTH, POWDER COATED ALUMINUM, COLOR TBD, SURFACE MOUNTED (REFER TO MFR. GUIDELINES)	
	TEE, GOTA FROM THE GREEN TO WITH GODELINES	
CODE	FABRICATED ENGINEERED STRUCTURES  DESCRIPTION	DETAIL
13-34-01	STEEL SHADE STRUCTURE, INSTALLED ON PAVING	A1/L-705
CODE	DESCRIPTION DESCRIPTION	DETAIL
26-56-01	LIGHT POLE, REF: ELEC DWGS	D7/L-702
26-56-03	HANDHOLE COVER, REF: ELEC DWGS	
	CURBS, GUTTERS, SIDEWALKS, AND DRIVEWAYS	
CODE	DESCRIPTION  CONCRETE CURR 6"W	DETAIL
32-16-01	CONCRETE CURB, 6"W , REF: SPEC SECTION 116800 FOR ALL EQUIP.	F1/L-701
	SITE EQUIPMENT AND STRUCTURES	
CODE 32-28-01	DESCRIPTION PLAYGROUND EQUIPMENT, 'DNA TOWER XL.04' BY BERLINER	DETAIL
32-28-02	PLAYGROUND EQUIPMENT, 'SUPERNOVA' BY KOMPAN	
32-28-03	PLAYGROUND EQUIPMENT, `SWINGO 2.4` BY BERLINER W/ (1) STANDARD SWING SEAT AND (1) ACCESSIBLE SWING SEAT (ZZXX0892) BY PLAYWORLD, OWNER TO	
32-28-04	KEEP SPARE STANDARD SEAT ADULT FITNESS EQUIPMENT, 'CROSS TRAINER' (NO TOUCHSCREEN) BY KOMPAN	
32-28-05	PLAYGROUND EQUIPMENT, `HULA-LOOP .01` BY BERLINER	
32-28-06 32-28-07	PLAYGROUND EQUIPMENT, 'TIPI CAROUSEL' W/ TOP BRACE BY KOMPAN ADULT FITNESS EQUIPMENT, 'CITY BIKE' (NO TOUCHSCREEN) BY KOMPAN	
32-28-07	PLAYGROUND EQUIPMENT, RACE CAR SPRINGER (ZZXX0555) BY PLAYWORLD	
32-28-09	PLAYGROUND EQUIPMENT, 'RHOMBUS' BY KOMPAN	
32-28-10	PLAYGROUND EQUIPMENT, `DOUBLE ZIPLINE, FLAT SPACE` W/ (2) TWO ZIPLINE START PLATFORMS BY KOMPAN	
32-28-11	PLAYGROUND EQUIPMENT, 'TIGHTROPE' BY GORIC	
	RIGID PAVING	
SYMBOL	DESCRIPTION DECORATIVE STAMPED CONRETE BAND, FORMLINER BY FITZGERALD MODEL: `16947	DETAIL
	DECORATIVE STAMPED CONRETE BAND, FORMLINER BY FITZGERALD MODEL: `16947 / 8" USED BRICK`	
	UNIT PAVING	
SYMBOL	DESCRIPTION	DETAIL
	CAST CONCRETE PAVERS, BITUMINOUS SETTING BED	A5/L-701
	AGGREGATE SURFACING	
	DESCRIPTION	DETAIL
SYMBOL	DECORATIVE GRAVEL, DARK GRAY, SIZED 1-1/4" TO 3/8"	D4/L-702
SYMBOL		
SYMBOL	ATHLETIC AND RECREATIONAL SURFACING	_
SYMBOL SYMBOL	DESCRIPTION	DETAIL
		DETAIL A7/L-701 A7/L-701









LANDSCAPE ARCHITECTURE

101 S Pennsylvania St.
Indianapolis, IN 46204
T: 317.633.4040
www.ratiodesign.com

PUBLIC WORKS PROJECT NO. 84003001-22-REST AREA INDIANA



STATE OF INDIANA
DEPARTMENT OF ADMINISTRATION
PUBLIC WORKS DIVISION
ROOM W467, INDIANA GOVERNMENT CENTER SOUTH
402 WEST WASHINGTON STREET
INDIANAPOLIS, INDIANA 46204

roject Number:

84003001-22-058-C1
equisition Number:

REST AREA
.ccount Number:

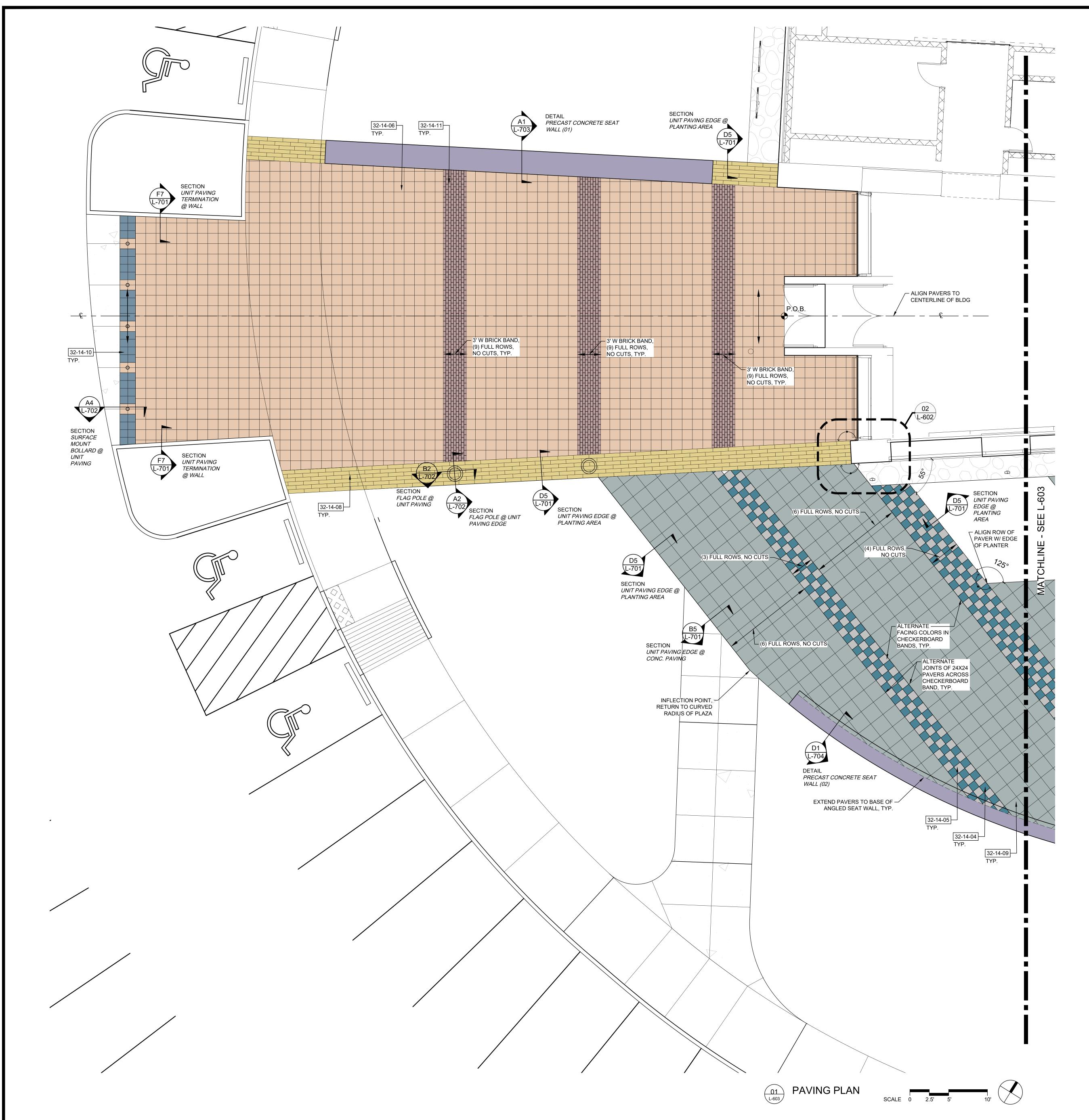
Designer:
RATIO

2023/02/23

-

PATIO 2023/02/23 Drafter: Drawing Scale:
DAPW Approval:
Client Approval:
Reference Number:

Sheet Name:
SITE ENLARGEMENT
PLAN



#### **GENERAL NOTES | SPECIALTY PAVING PLANS:**

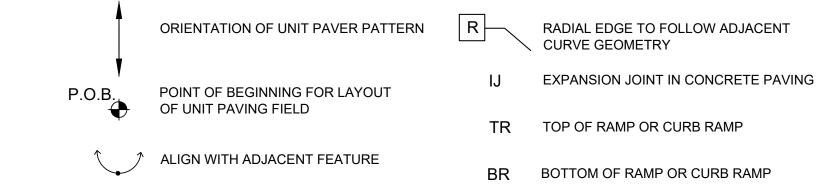
- 1. WORK SHOWN ON THE DRAWINGS SHALL BE BASE BID UNLESS SPECIFICALLY NOTED TO BE BY ALTERNATE BID.
  - 2. COORDINATE ALL WORK WITH OTHER DESIGN DISCIPLINES.
- 3. EXISTING AND PROPOSED UTILITIES THAT ARE SHOWN ARE FOR REFERENCE ONLY. REFER TO THE SITE SURVEY FOR EXISTING UTILITIES AND VERIFY ALL IN THE FIELD. REFER TO THE SITE ELECTRICAL PLAN FOR PROPOSED SITE LIGHTING AND POWER DISTRIBUTION EQUIPMENT. REFER TO CIVIL DRAWINGS FOR ALL OTHER PROPOSED LITTLES.
- 4. REFERENCE NOTES SCHEDULE MAY APPEAR ON MULTIPLE SHEETS. NOT ALL REFERENCE NOTES APPEAR ON EACH SHEET.
- 5. UNIT PAVERS TO BE SET PARALLEL / PERPENDICULAR WITH STREET CURB UNLESS OTHERWISE NOTED.
- 6. UNIT PAVERS TO HAVE A CONSISTENT SAND SWEPT JOINT IN ACCORDANCE WITH THE SPECIFICATIONS. UNIT PAVERS SHALL BE INSTALLED TO ALIGN JOINTS WITH ADJACENT UNIT PAVER JOINTS, FACE OF LIMESTONE PLANTER CURB, INTEGRAL CONCRETE CURB, BACK OF STREET CURB, AND ALL CONCRETE UNLESS OTHERWISE NOTED.
- 7. ALL FIELD CUTS SHALL BE PERFORMED TO MAINTAIN A MINIMUM 1/3 UNIT PAVER WIDTH, UNLESS NOTED OTHERWISE.
- 8. ALL CUTS ON BEVELED UNIT PAVERS ARE TO BE FROM MIDDLE OF UNIT PAVER AS REQUIRED TO ENSURE NO UNIT PAVERS HAVE A CUT EDGE ABUTTING A BEVELED EDGE.
- 9. FOR ALL RADIAL APPLICATIONS IDENTIFIED, CUT UNIT PAVERS INTO WEDGES TO MAINTAIN MAXIMUM UNIT PAVER WIDTH, UNLESS NOTED OTHERWISE.

#### 10. <u>DEFINITIONS</u>:

- 10.1. <u>POINT OF BEGINNING:</u> AS STARTING UNIT PAVER LAYOUT TO FIT SPECIFIC DESIGN CONDITION IN ORDER TO HAVE ZERO CUTS.
- 10.2. <u>CUT LINE:</u> DESIGNATED LOCATION TO CUT UNIT PAVERS TO MATCH UP ADJOINING UNIT PAVING FIELD. ADJOINING UNIT PAVING FIELDS SHOULD MATCH IN OVERALL UNIT PAVER MODULE (OR PATTERN) SO THE MODULE (OR PATTERN) APPEARS TO BE CONSISTENT ACROSS FIELDS.
- 10.3. <u>UNIT PAVING FIELD:</u> MASS OF UNIT PAVERS RELYING ON A SINGLE POINT OF BEGINNING.

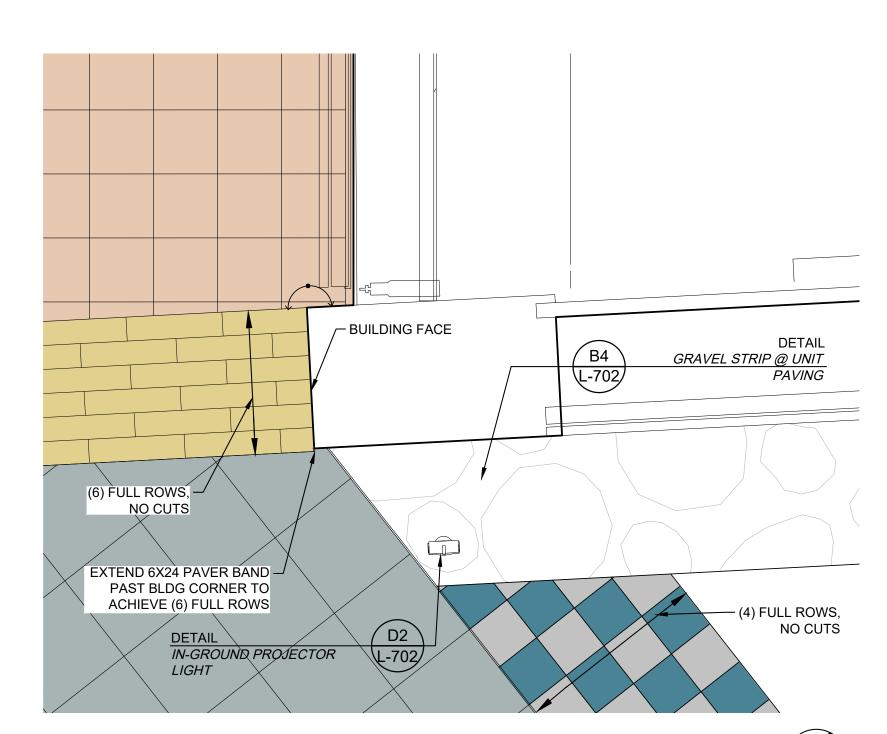
#### LEGEND:

32-15-01



	REFER	ENCE NOTES SCHEDULE	
		PRECAST ARCHITECTURAL CONCRETE	
	CODE	DESCRIPTION	DETAIL
	03-45-05	PRECAST CONCRETE WALL, REF: SITE PLAN	
		RIGID PAVING	
	CODE	DESCRIPTION	DETAIL
· · · · · · · · · · · · · · · · · · ·	32-13-01	CONCRETE PAVING, STANDARD, LIGHT DUTY	A1/L-70
		UNIT PAVING	
	CODE	DESCRIPTION	DETAIL
	32-14-06	16"x16" CONCRETE PAVER, 2" THICK, `HEP-20` ECOPREMIER ARCHITECTURAL PAVER BY WAUSAU TILE	A5/L-70
	32-14-07	12"x12" CONCRETE PAVER, 2" THICK, `VAR-70` AURORA ARCHITECTURAL PAVER BY WAUSAU TILE	A5/L-70
	32-14-08	6"x24" CONCRETE PAVER, 2" THICK, `GTX-120` GRANITEX ARCHITECURAL PAVER BY WAUSAU TILE	A5/L-70
	32-14-09	24"x24" CONCRETE PAVER, 2" THICK, `HEP-20` ECOPREMIER ARCHITECURAL PAVER BY WAUSAU TILE	A5/L-70
	32-14-10	12"x12" CONCRETE PAVER W/ ADA DETECTABLE WARNING SURFACE BY WAUSAU TILE, 2" THICK, COLOR TO MATCH ADJACENT	A5/L-70
	32-14-11	HISTORICAL BRICK FROM INDIANAPOLIS MOTOR SPEEDWAY, CUT IN HALF TO MAKE PAVERS BY CONTRACTOR. CONTRACTOR TO SOURCE FROM BO-MAR INDUSTRIES, CONTACT: ADAM LEE, PH: (317) 899-1240.	
			•
		AGGREGATE SURFACING	
	CODE	DESCRIPTION	DETAIL
11000 111000 1	1.11		

DECORATIVE GRAVEL, DARK GRAY, SIZED 1-1/4" TO 3/8"













LANDSCAPE ARCHITECTURE
101 S Pennsylvania St.
Indianapolis, IN 46204
T: 317.633.4040
www.ratiodesign.com

ANDSCAPE ARCHITECTURE
101 S Pennsylvania St.
Indianapolis, IN 46204
T: 317.633.4040
www.ratiodesign.com

© WORKS PROJECT NO. 84003001-22 REST AREA INDIANA



PUBLIC WORKS DIVISTRATION
ROOM W467, INDIANA GOVERNMENT CENTER SOUTH
402 WEST WASHINGTON STREET
INDIANAPOLIS, INDIANA 46204

Revisions:

D4/L-702

Project Number:

84003001-22-058-C1

Requisition Number:

REST AREA

Account Number:

Designer:
PATIO

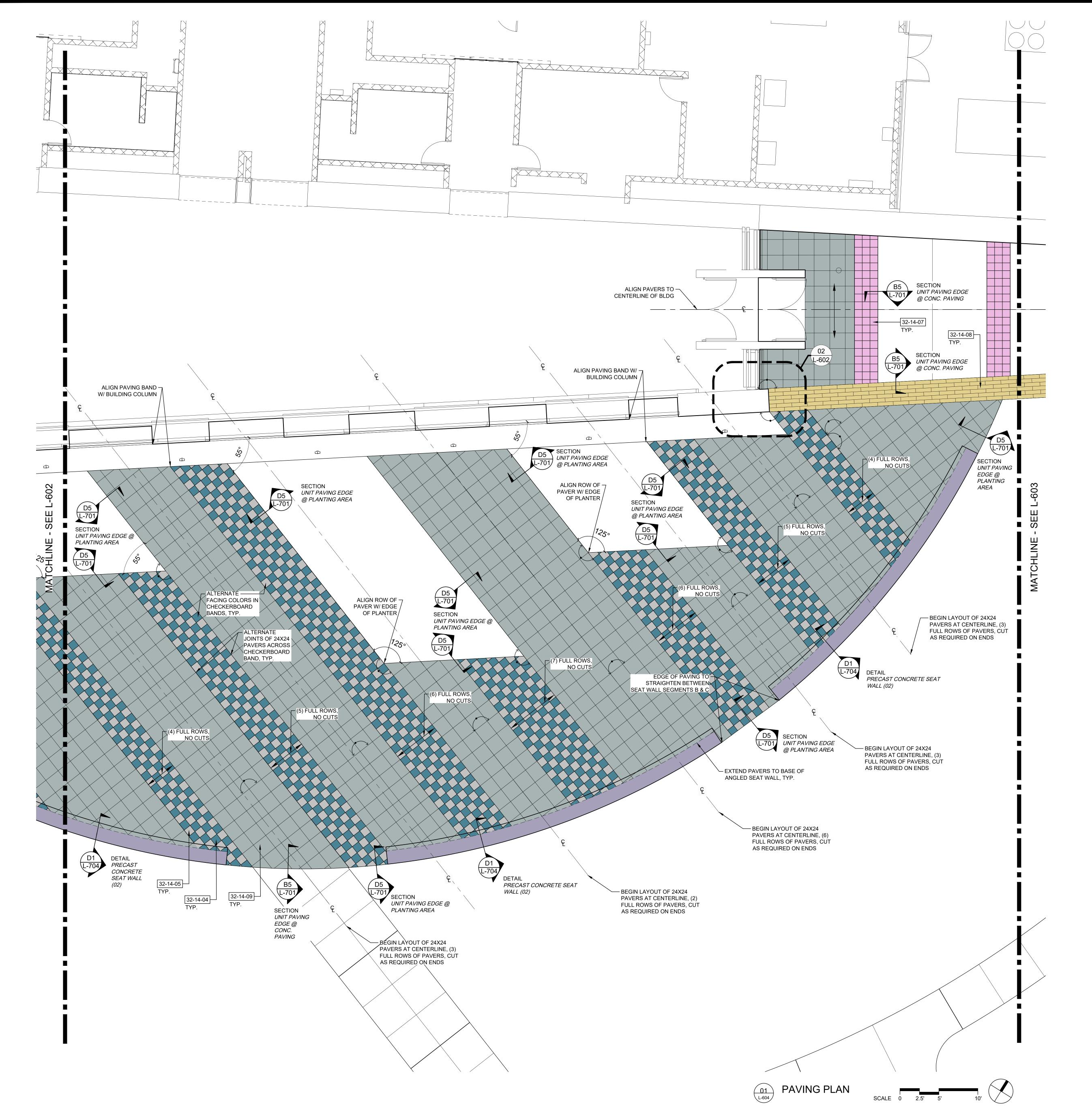
Drawing Date:
2023/02/23

Drafter:
Drawing Scale:

DAPW Approval:

t Approval:
ence Number:

Sheet Name:
PAVING PLAN



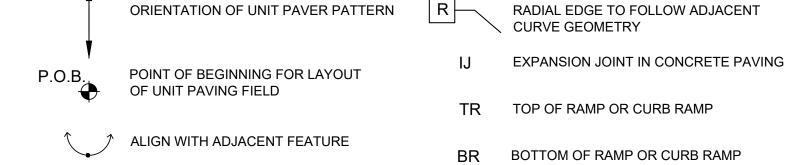
#### **GENERAL NOTES | SPECIALTY PAVING PLANS:**

- 1. WORK SHOWN ON THE DRAWINGS SHALL BE BASE BID UNLESS SPECIFICALLY NOTED TO BE BY ALTERNATE BID.
- 2. COORDINATE ALL WORK WITH OTHER DESIGN DISCIPLINES.
- 3. EXISTING AND PROPOSED UTILITIES THAT ARE SHOWN ARE FOR REFERENCE ONLY. REFER TO THE SITE SURVEY FOR EXISTING UTILITIES AND VERIFY ALL IN THE FIELD. REFER TO THE SITE ELECTRICAL PLAN FOR PROPOSED SITE LIGHTING AND POWER DISTRIBUTION EQUIPMENT. REFER TO CIVIL DRAWINGS FOR ALL OTHER PROPOSED
- 4. REFERENCE NOTES SCHEDULE MAY APPEAR ON MULTIPLE SHEETS. NOT ALL REFERENCE NOTES APPEAR ON EACH SHEET.
- 5. UNIT PAVERS TO BE SET PARALLEL / PERPENDICULAR WITH STREET CURB UNLESS OTHERWISE NOTED.
- 6. UNIT PAVERS TO HAVE A CONSISTENT SAND SWEPT JOINT IN ACCORDANCE WITH THE SPECIFICATIONS. UNIT PAVERS SHALL BE INSTALLED TO ALIGN JOINTS WITH ADJACENT UNIT PAVER JOINTS, FACE OF LIMESTONE PLANTER CURB, INTEGRAL CONCRETE CURB, BACK OF STREET CURB, AND ALL CONCRETE UNLESS OTHERWISE
- 7. ALL FIELD CUTS SHALL BE PERFORMED TO MAINTAIN A MINIMUM 1/3 UNIT PAVER WIDTH, UNLESS NOTED OTHERWISE.
- 8. ALL CUTS ON BEVELED UNIT PAVERS ARE TO BE FROM MIDDLE OF UNIT PAVER AS REQUIRED TO ENSURE NO UNIT PAVERS HAVE A CUT EDGE ABUTTING A BEVELED EDGE.
- 9. FOR ALL RADIAL APPLICATIONS IDENTIFIED, CUT UNIT PAVERS INTO WEDGES TO MAINTAIN MAXIMUM UNIT PAVER WIDTH, UNLESS NOTED OTHERWISE.

#### 10. <u>DEFINITIONS</u>:

- 10.1. POINT OF BEGINNING: AS STARTING UNIT PAVER LAYOUT TO FIT SPECIFIC DESIGN CONDITION IN ORDER TO HAVE ZERO CUTS.
- 10.2. <u>CUT LINE</u>: DESIGNATED LOCATION TO CUT UNIT PAVERS TO MATCH UP ADJOINING UNIT PAVING FIELD. ADJOINING UNIT PAVING FIELDS SHOULD MATCH IN OVERALL UNIT PAVER MODULE (OR PATTERN) SO THE MODULE (OR PATTERN) APPEARS TO BE CONSISTENT ACROSS FIELDS.
- 10.3. <u>UNIT PAVING FIELD:</u> MASS OF UNIT PAVERS RELYING ON A SINGLE POINT OF BEGINNING.

#### **LEGEND**:

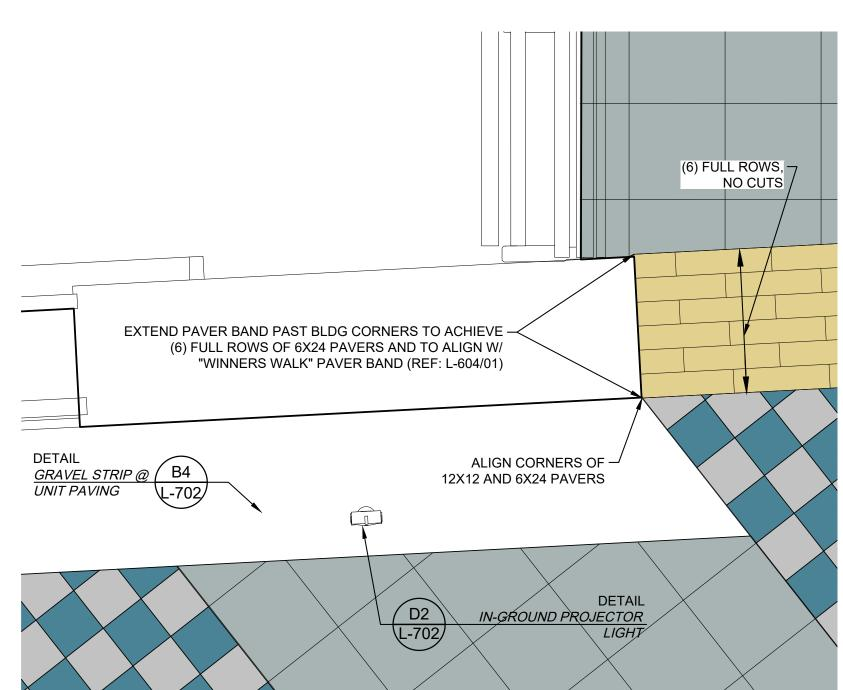


		PRECAST ARCHITECTURAL CONCRETE	
	CODE	DESCRIPTION	DETAIL
	03-45-05	PRECAST CONCRETE WALL, REF: SITE PLAN	
		RIGID PAVING	
	CODE	DESCRIPTION	DETAIL
<b>1</b>	32-13-01	CONCRETE PAVING, STANDARD, LIGHT DUTY	A1/L-701
		UNIT PAVING	
	CODE	DESCRIPTION	DETAIL
	32-14-06	16"x16" CONCRETE PAVER, 2" THICK, `HEP-20` ECOPREMIER ARCHITECTURAL PAVER BY WAUSAU TILE	A5/L-701
	32-14-07	12"x12" CONCRETE PAVER, 2" THICK, `VAR-70` AURORA ARCHITECTURAL PAVER BY WAUSAU TILE	A5/L-701
	32-14-08	6"x24" CONCRETE PAVER, 2" THICK, `GTX-120` GRANITEX ARCHITECURAL PAVER BY WAUSAU TILE	A5/L-701
	32-14-09	24"x24" CONCRETE PAVER, 2" THICK, `HEP-20` ECOPREMIER ARCHITECURAL PAVER BY WAUSAU TILE	A5/L-701
	32-14-10	12"x12" CONCRETE PAVER W/ ADA DETECTABLE WARNING SURFACE BY WAUSAU TILE, 2" THICK, COLOR TO MATCH ADJACENT	A5/L-701
	32-14-11	HISTORICAL BRICK FROM INDIANAPOLIS MOTOR SPEEDWAY, CUT IN HALF TO MAKE PAVERS BY CONTRACTOR. CONTRACTOR TO SOURCE FROM BO-MAR INDUSTRIES, CONTACT: ADAM LEE, PH: (317) 899-1240.	

DECORATIVE GRAVEL, DARK GRAY, SIZED 1-1/4" TO 3/8"

DESCRIPTION

32-15-01













LANDSCAPE ARCHITECTURE 101 S Pennsylvania St. Indianapolis, IN 46204 T: 317.633.4040 www.ratiodesign.com



**PUBLIC** 

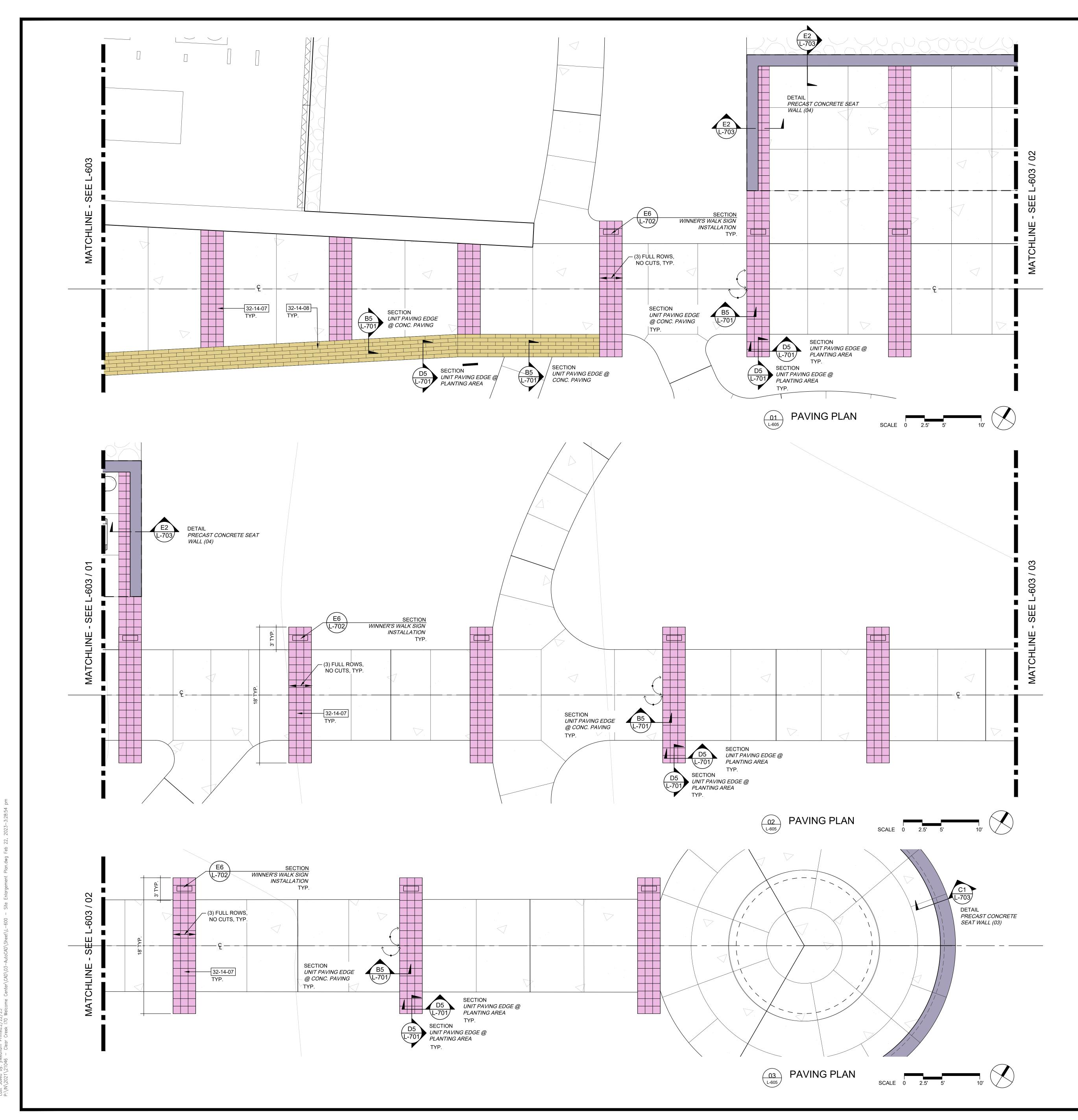
DETAIL

D4/L-702

84003001-22-058-C

Designer: Drawing Date: 2023/02/23

PAVING PLAN



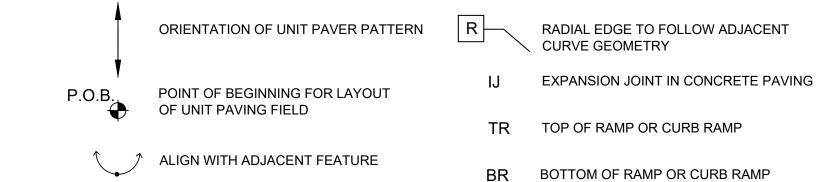
#### **GENERAL NOTES | SPECIALTY PAVING PLANS:**

- 1. WORK SHOWN ON THE DRAWINGS SHALL BE BASE BID UNLESS SPECIFICALLY NOTED TO BE BY ALTERNATE BID.
  - 2. COORDINATE ALL WORK WITH OTHER DESIGN DISCIPLINES.
- 3. EXISTING AND PROPOSED UTILITIES THAT ARE SHOWN ARE FOR REFERENCE ONLY. REFER TO THE SITE SURVEY FOR EXISTING UTILITIES AND VERIFY ALL IN THE FIELD. REFER TO THE SITE ELECTRICAL PLAN FOR PROPOSED SITE LIGHTING AND POWER DISTRIBUTION EQUIPMENT. REFER TO CIVIL DRAWINGS FOR ALL OTHER PROPOSED
- 4. REFERENCE NOTES SCHEDULE MAY APPEAR ON MULTIPLE SHEETS. NOT ALL REFERENCE NOTES APPEAR ON EACH SHEET.
- 5. UNIT PAVERS TO BE SET PARALLEL / PERPENDICULAR WITH STREET CURB UNLESS OTHERWISE NOTED.
- 6. UNIT PAVERS TO HAVE A CONSISTENT SAND SWEPT JOINT IN ACCORDANCE WITH THE SPECIFICATIONS. UNIT PAVERS SHALL BE INSTALLED TO ALIGN JOINTS WITH ADJACENT UNIT PAVER JOINTS, FACE OF LIMESTONE PLANTER CURB, INTEGRAL CONCRETE CURB, BACK OF STREET CURB, AND ALL CONCRETE UNLESS OTHERWISE
- 7. ALL FIELD CUTS SHALL BE PERFORMED TO MAINTAIN A MINIMUM 1/3 UNIT PAVER WIDTH, UNLESS NOTED OTHERWISE.
- 8. ALL CUTS ON BEVELED UNIT PAVERS ARE TO BE FROM MIDDLE OF UNIT PAVER AS REQUIRED TO ENSURE NO UNIT PAVERS HAVE A CUT EDGE ABUTTING A BEVELED EDGE.
- 9. FOR ALL RADIAL APPLICATIONS IDENTIFIED, CUT UNIT PAVERS INTO WEDGES TO MAINTAIN MAXIMUM UNIT PAVER WIDTH, UNLESS NOTED OTHERWISE.

#### 10. <u>DEFINITIONS</u>:

- 10.1. POINT OF BEGINNING: AS STARTING UNIT PAVER LAYOUT TO FIT SPECIFIC DESIGN CONDITION IN ORDER TO HAVE ZERO CUTS.
- 10.2. <u>CUT LINE</u>: DESIGNATED LOCATION TO CUT UNIT PAVERS TO MATCH UP ADJOINING UNIT PAVING FIELD. ADJOINING UNIT PAVING FIELDS SHOULD MATCH IN OVERALL UNIT PAVER MODULE (OR PATTERN) SO THE MODULE (OR PATTERN) APPEARS TO BE CONSISTENT ACROSS FIELDS.
- 10.3. <u>UNIT PAVING FIELD:</u> MASS OF UNIT PAVERS RELYING ON A SINGLE POINT OF BEGINNING.

#### **LEGEND**:



	REFERENCE NOTES SCHEDULE				
		PRECAST ARCHITECTURAL CONCRETE			
	CODE	DESCRIPTION	DETAIL		
	03-45-05	PRECAST CONCRETE WALL, REF: SITE PLAN			
		RIGID PAVING			
	CODE	DESCRIPTION	DETAIL		
· · · · · · · · · · · · · · · · · · ·	32-13-01	CONCRETE PAVING, STANDARD, LIGHT DUTY	A1/L-701		
		UNIT PAVING			
	CODE	DESCRIPTION	DETAIL		
	32-14-06	16"x16" CONCRETE PAVER, 2" THICK, `HEP-20` ECOPREMIER ARCHITECTURAL PAVER BY WAUSAU TILE	A5/L-701		
	32-14-07	12"x12" CONCRETE PAVER, 2" THICK, `VAR-70` AURORA ARCHITECTURAL PAVER BY WAUSAU TILE	A5/L-701		
	32-14-08	6"x24" CONCRETE PAVER, 2" THICK, `GTX-120` GRANITEX ARCHITECURAL PAVER BY WAUSAU TILE	A5/L-701		
	32-14-09	24"x24" CONCRETE PAVER, 2" THICK, `HEP-20` ECOPREMIER ARCHITECURAL PAVER BY WAUSAU TILE	A5/L-701		
	32-14-10	12"x12" CONCRETE PAVER W/ ADA DETECTABLE WARNING SURFACE BY WAUSAU TILE, 2" THICK, COLOR TO MATCH ADJACENT	A5/L-701		
	32-14-11	HISTORICAL BRICK FROM INDIANAPOLIS MOTOR SPEEDWAY, CUT IN HALF TO MAKE PAVERS BY CONTRACTOR. CONTRACTOR TO SOURCE FROM BO-MAR INDUSTRIES, CONTACT: ADAM LEE, PH: (317) 899-1240.			
		AGGREGATE SURFACING			
	CODE	DESCRIPTION	DETAIL		

DECORATIVE GRAVEL, DARK GRAY, SIZED 1-1/4" TO 3/8"













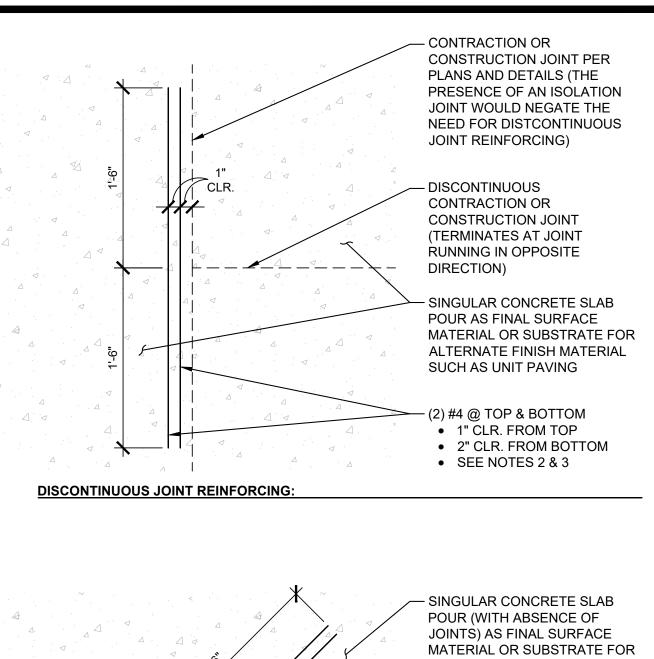
STATE OF INDIANA
DEPARTMENT OF ADMINISTRATION
PUBLIC WORKS DIVISION

D4/L-702

84003001-22-058-C1 REST AREA

Designer: Drawing Date: 2023/02/23

PAVING PLAN



- CONCRETE RIBBON

**BROOM FINISH** 

- FINISH GRADE

**CURB W/ TRANSVERSE** 

- #3 HORIZ. (CONT.) @

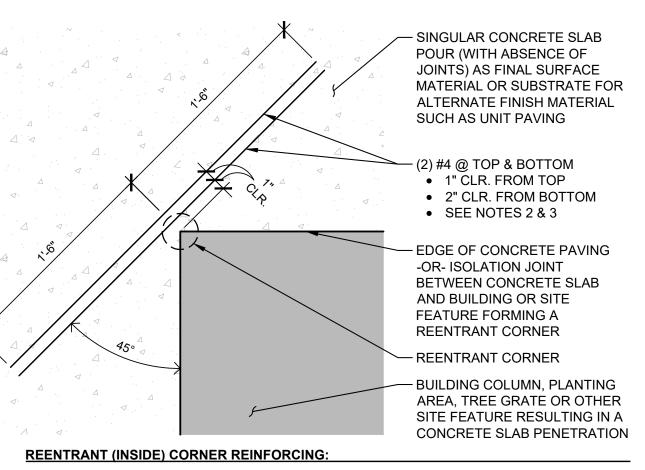
DOG PARK

P-21046-58

SURFACE

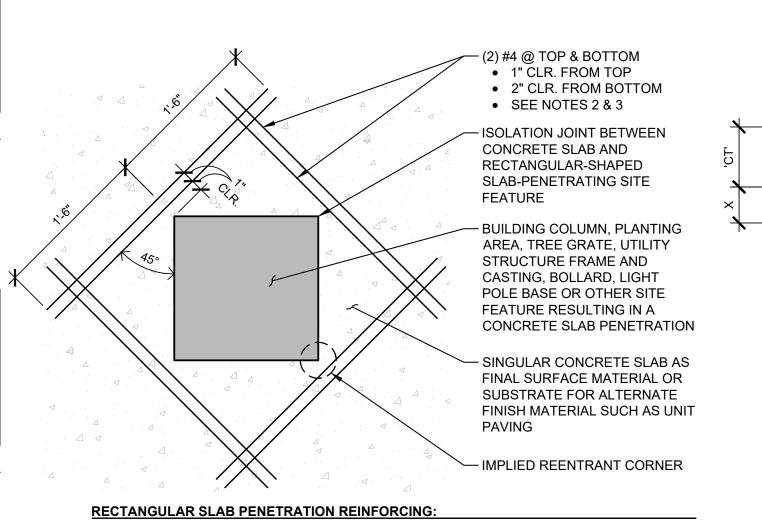
TOP & BOTTOM

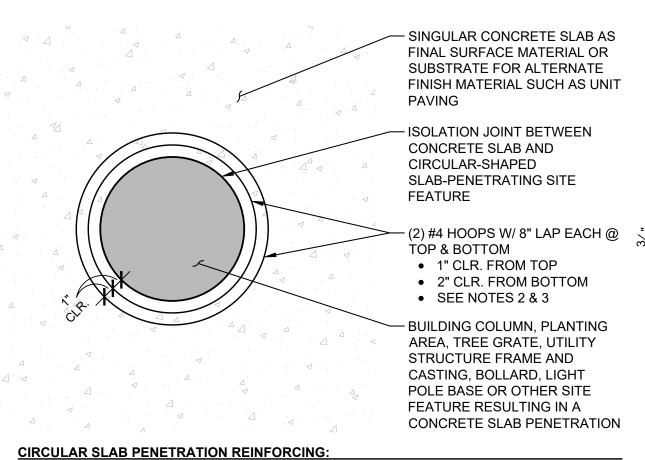
- #4 VERT. @ 18" O.C.



. SEE DIVISION 32 OF THE SPECIFICATIONS FOR ADDITIONAL INFORMATION. 2. DO NOT LET REINFORCEMENT CROSS SAWCUTS NEARBY OR OTHER JOINTS THAT ALLOW FOR MOVEMENT . BOTTOM REINFORCEMENT IS REQUIRED ONLY FOR SLABS GREATER THAN OR EQUAL TO 6-INCHES IN DEPTH. TOP REINFORCEMENT IS REQUIRED AT ALL INSTANCES.

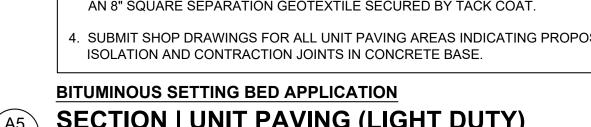
#### BITUMINOUS SETTING BED APPLICATION SPECIAL CONDITIONS D4 PLAN DETAIL | CONCRETE PAVING REINFORCING D5 √ SECTION | UNIT PAVING EDGE @ PLANTING AREA





. SEE DIVISION 32 OF THE SPECIFICATIONS FOR ADDITIONAL INFORMATION. 2. DO NOT LET REINFORCEMENT CROSS SAWCUTS NEARBY OR OTHER JOINTS THAT ALLOW FOR MOVEMENT. . BOTTOM REINFORCEMENT IS REQUIRED ONLY FOR SLABS GREATER THAN OR EQUAL TO 6-INCHES IN DEPTH. TOP REINFORCEMENT IS REQUIRED AT ALL INSTANCES.

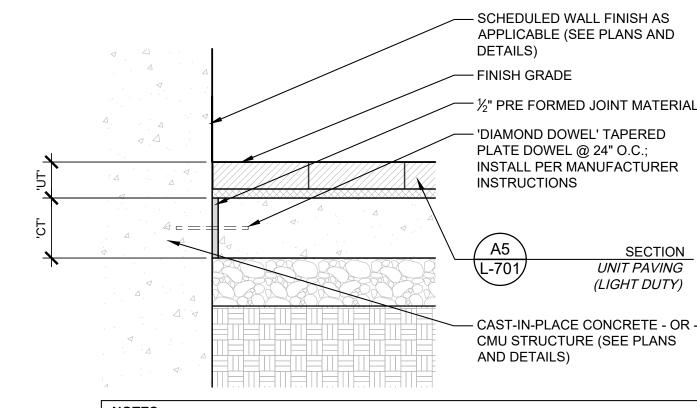
**SLAB PENETRATIONS** A4 PLAN DETAIL | CONCRETE PAVING REINFORCING A5 SECTION | UNIT PAVING (LIGHT DUTY) P-21046-05



. DO NOT CREATE DAM CONDITIONS IN CONCRETE PAVING SUBSTRATE THAT WILL PREVENT THE FLOW OF SUBSURFACE DRAINAGE RUNOFF. IF DAM CONDITIONS OR OTHER LOW POINTS EXIST IN THE CONCRETE PAVING SUBSTRATE, PROVIDE 2"Ø WEEP HOLES AT 2'-0" O.C. AS REQUIRED TO SUFFICIENTLY DRAIN THE CONCRETE SURFACE. FILL WEEP HOLES WITH A FREE-DRAINING AGGREGATE AND COVER WITH AN 8" SQUARE SEPARATION GEOTEXTILE SECURED BY TACK COAT. SUBMIT SHOP DRAWINGS FOR ALL UNIT PAVING AREAS INDICATING PROPOSED

UNIT PAVING JOINTS: UNIT PAVERS TO HAVE A CONSISTENT SAND SWEPT JOINT IN

. SEE DIVISION 32 OF THE SPECIFICATIONS FOR ADDITIONAL INFORMATION.



#### 1. SEE DIVISION 32 OF THE SPECIFICATIONS FOR ADDITIONAL INFORMATION.

- 2. COMPLY WITH PRIMARY UNIT PAVING SECTION DETAILS IDENTIFIED ON PLANS
- 3. 'CT' = NOMINAL CONCRETE PAVING THICKNESS. 'UT' = NOMINAL UNIT PAVING AND SETTING BED THICKNESS. SEE PLANS AND UNIT PAVING DETAILS FOR ADDITIONAL INFORMATION

#### **BITUMINOUS SETTING BED APPLICATION**

- EDGE OF UNIT PAVING AS

- SCHEDULED UNIT PAVING

- PRE-MANUFACTURED UNIT

1-5/8" 'STRUCTUREDGE' BY

IN STRICT ACCORDANCE W/

RAMSET/HILTI ¾" NAIL, PER

PERMALOC INSTALLATION

PAVING EDGE RESTRAINT, 3/16" X

SHOWN ON PLANS

(SEE PLANS)

(SEE PLANS)

- FINISH GRADE

GUIDELINES

(SEE PLANS)

(SEE PLANS)

. SEE DIVISION 32 OF THE SPECIFICATIONS FOR ADDITIONAL INFORMATION

1. SEE DIVISION 32 OF THE SPECIFICATIONS FOR ADDITIONAL INFORMATION.

2. COMPLY WITH PRIMARY UNIT PAVING SECTION DETAILS IDENTIFIED ON PLANS

'CT' = NOMINAL CONCRETE PAVING THICKNESS. 'UT' = NOMINAL UNIT PAVING AND SETTING BED THICKNESS. SEE PLANS AND UNIT PAVING DETAILS FOR ADDITIONAL

INFORMATION.

INFORMATION.

**BITUMINOUS SETTING BED APPLICATION** 

COMPLY WITH PRIMARY UNIT PAVING SECTION DETAILS IDENTIFIED ON PLANS.

3. 'CT' = NOMINAL CONCRETE PAVING THICKNESS. 'UT' = NOMINAL UNIT PAVING AND

SETTING BED THICKNESS. SEE PLANS AND UNIT PAVING DETAILS FOR ADDITIONAL

. SUBMIT PRODUCT DATA FOR PRE-MANUFACTURED UNIT PAVING EDGE RESTRAINT

- PLANTING SOIL MIX

- SCHEDULED CONCRETE

COMPACTED No. 53 STONE

- COMPACTED SUBGRADE TO

95% STANDARD PROCTOR

SCHEDULE CONCRETE PAVING

- 3/4" BITUMINOUS SETTING BED

CONCRETE PAVING SLAB

CONCRETE PAVING JOINT

COMPACTED No. 53 STONE

COMPACTED SUBGRADE TO

95% STANDARD PROCTOR

- CONCRETE JOINT DOWEL PER

W/ THICKENED EDGE (SEE

- SCHEDULED UNIT PAVING

(SEE PLANS)

TACK COAT

(SPEC. 321313)

FINISH GRADE

(SEE PLANS)

- TACK COAT

(SPEC. 321313)

- MASTIC ADHESIVE

— SCHEDULED UNIT PAVING

- 3/4" BITUMINOUS SETTING BED

CONCRETE PAVING SLAB

- COMPACTED No. 53 STONE

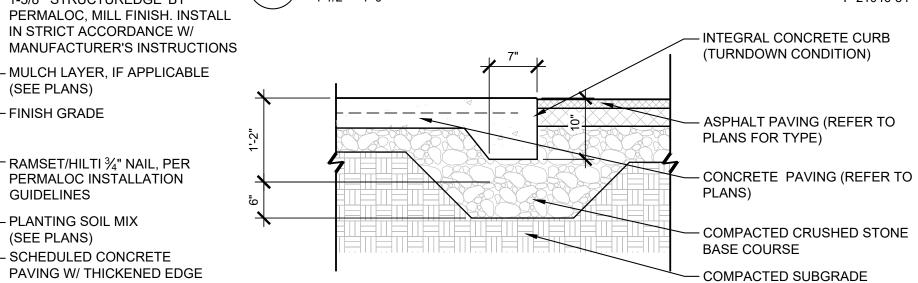
· COMPACTED SUBGRADE TO

95% STANDARD PROCTOR

— MASTIC ADHESIVE

FOR UNIT PAVER SUBSTRATE

SECTION | UNIT PAVING TERMINATION @ WALL



1. SEE DIVISIONS 31 AND 32 OF THE SPECIFICATIONS FOR ADDITIONAL INFORMATION.

- 2.1. SINGLE-ENTRY SAWCUT CONTRACTION JOINTS (1" DEPTH) LOCATED 10'-0" O.C. UNLESS NOTED OTHERWISE, SHALL BE PROVIDED.
- 2.2. CONTRACTION AND ISOLATION JOINTS SHALL ALIGN WITH SUCH JOINTS FOR ADJOINING CONCRETE PAVING AS SHOWN ON PLANS. SEE XX/00 FOR ADDITIONAL INFORMATION.

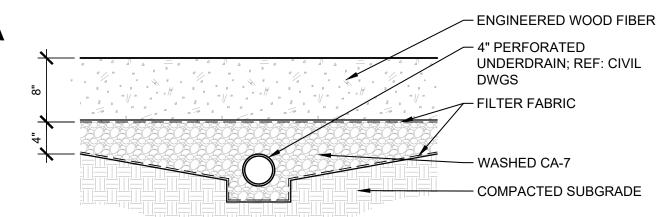
### **BATTERED FACE**

**SECTION | CONCRETE CURB (FLUSH)** \L-701 \/ 3/4" = 1'-0"

P-21046-76

P-21046-37

PERFORATED UNDERDRAIN:



## **DETAIL | DOG PARK SURFACE**

-FINISH GRADE; REF: GRADING -%" TOP COURSE -CUSHION BASE (THICKNESS DEPENDENT ON CRITICAL FALL HEIGHT REQUIREMENT) 4 OZ. NONWOVEN GEOTEXTILE FILTER FABRIC OVER ENTIRE AREA FREE-DRAINING COMPACTED Ø%" WASHED AGGREGATE (OR AS SPECIFIED BY MANUFACTURER -OR- INSTALLER) COMPACTED SUBGRADE TO 95% STANDARD PROCTOR

SECTION | UNIT PAVING EDGE @ CONC. PAVING REF: CIVIL DWGS . MANUFACTURER/INSTALLER/CONTRACTOR SHALL PROVIDE A PLAYGROUND PROTECTIVE SURFACING SYSTEM THAT ACHIEVES CRITICAL FALL HEIGHT PROTECTION AS SPECIFIED PER EACH PIECE OF PLAYGROUND EQUIPMENT.

> 2. MINIMUM DEPTH OF PLAYGROUND PROTECTIVE SURFACING TO PROVIDE THE SPECIFIED CRITICAL FALL HEIGHT PROTECTION SHALL BE AS FOLLOWS FOR THE BASIS-OF-DESIGN MANUFACTURER AND PRODUCT: CRITICAL FALL HEIGHT (CFH) - PLAYGROUND PROTECTIVE SURFACING DEPTH (PPS)

4'-0" CFH - 2.00" 5'-0" CFH - 2.50" 6'-0" CFH - 3.00"

3. FOR ANY SUBSTITUTE OR APPROVED EQUAL MANUFACTURERS AND PRODUCTS, THE MANUFACTURER/INSTALLER/CONTRACTOR SHALL BE RESPONSIBLE FOR VERIFYING PLAYGROUND PROTECTIVE SURFACING DEPTHS NEEDED TO PROVIDE THE SPECIFIED CRITICAL FALL HEIGHT PROTECTION FOR THAT MANUFACTURER AND PRODUCT.

4. INSTALLATION SHALL BE COMPLETED IN STRICT ACCORDANCE WITH THE SPECIFICATIONS AND MANUFACTURER'S INSTRUCTIONS.

5. BINDER USED IN MATTING TO BE ALIPHATIC TO HELP RETAIN COLOR AND INCREASE TENSILE STRENGTH.

B. CONFIGURE AGGREGATE SUBSURFACE AS REQUIRED FOR POSITIVE DRAINAGE TO STORM STRUCTURE. THE SURFACE GRADING OF THE PLAYGROUND PROTECTIVE SURFACING WILL NOT CORRESPOND WITH OR FOLLOW THE GRADING OF THE SUBSURFACE. AS A RESULT, THE THICKNESS OF THE PLAYGROUND PROTECTIVE SURFACING WILL VARY AND PROVIDE ADDITIONAL CRITICAL FALL HEIGHT PROTECTION BEYOND WHAT IS SPECIFIED.

. FINISH TOP SURFACE AT A CONSTANT , SMOOTH FINISH ELEVATION OF MAX. SLOPE OF 1.75% IN ALL DIRECTIONS.

3. TOP COURSE PLAY SURFACE TO BE A MIX OF 4 COLORS:

8.1. COLOR 1 TO BE 50% BLACK & 50% GRAY 8.2. COLOR 2 TO BE 50% BLACK & 50% DARK GRAY

8.3. COLOR 3 TO BE 50% BLACK & 50% BLUE 8.4. COLOR 4 TO BE 50% BLACK & 50% DARK BLUE 8.5. FINAL COLOR SELECTION AND DIGITAL GRAPHICS TO BE PROVIDED TO THE CONTRACTOR FOR LAYOUT PURPOSES DURING SHOP DRAWING PROCESS.

SECTION | PLAYGROUND PROTECTIVE SURFACING P-21046-10

LA80920012







**RATIO** LANDSCAPE ARCHITECTURE 101 S Pennsylvania St. T: 317.633.4040

www.ratiodesign.com



BI

84003001-22-058-C **REST AREA** 

Drawing Date: 2023/02/23 RATIO DAPW Approval:

erence Number: uilding Reference:


SITE DETAILS

L-701

P-21046-06

ACCORDANCE WITH THE SPECIFICATIONS.

P-21046-07



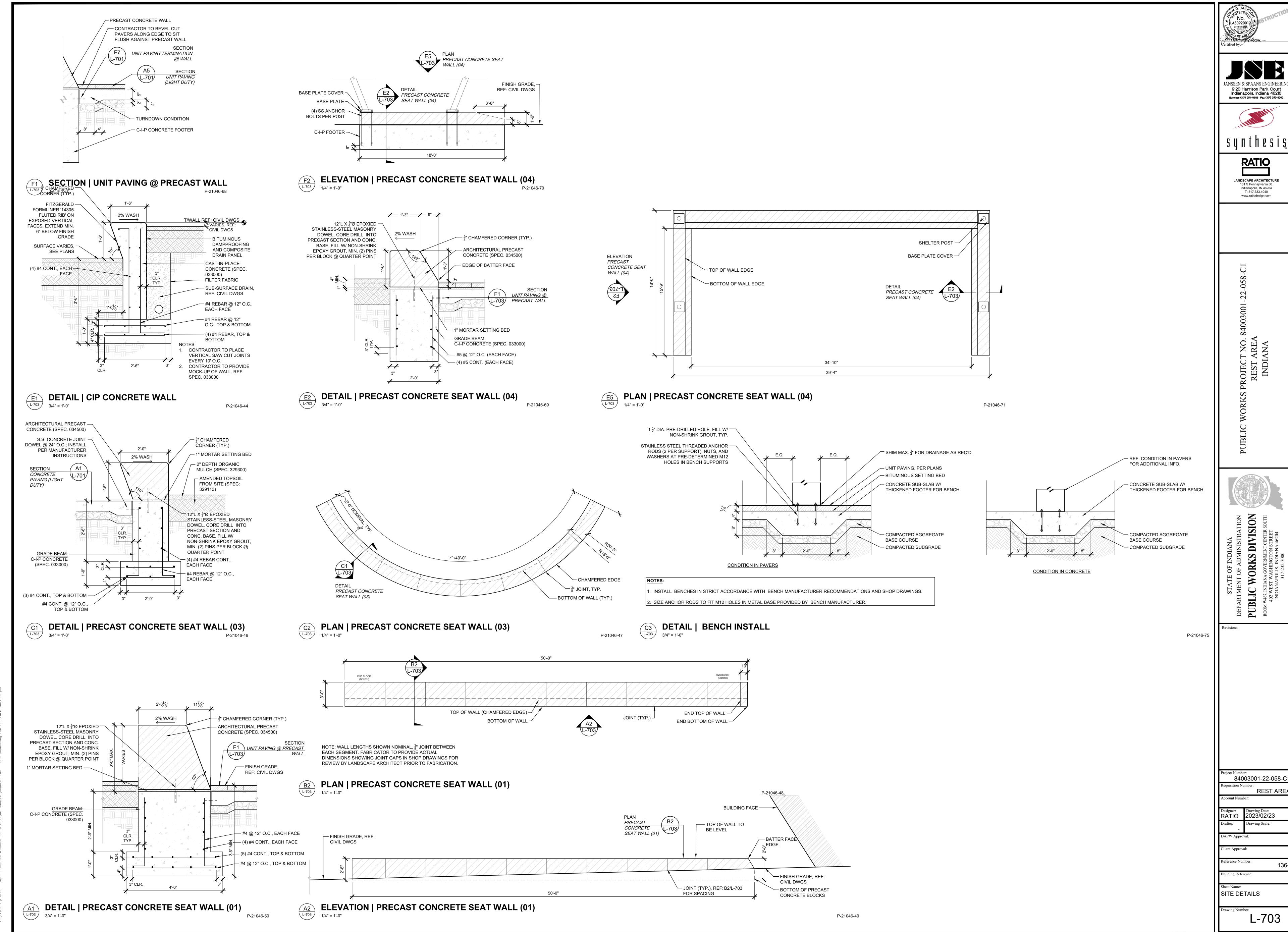
* LA80920012 *
STATE OF CAPE ARCHITICATE A

9120 Harrison Park Court Indianapolis, Indiana 46216
Business (317) 254-9686 Fax (317) 259-8262



**RATIO** LANDSCAPE ARCHITECTURE 101 S Pennsylvania St. Indianapolis, IN 46204 T: 317.633.4040 www.ratiodesign.com

84003001-22-058-C **REST AREA** Drawing Date: 2023/02/23



9120 Harrison Park Court Indianapolis, Indiana 46216 Business (317) 254-9686 Fax (317) 259-8262

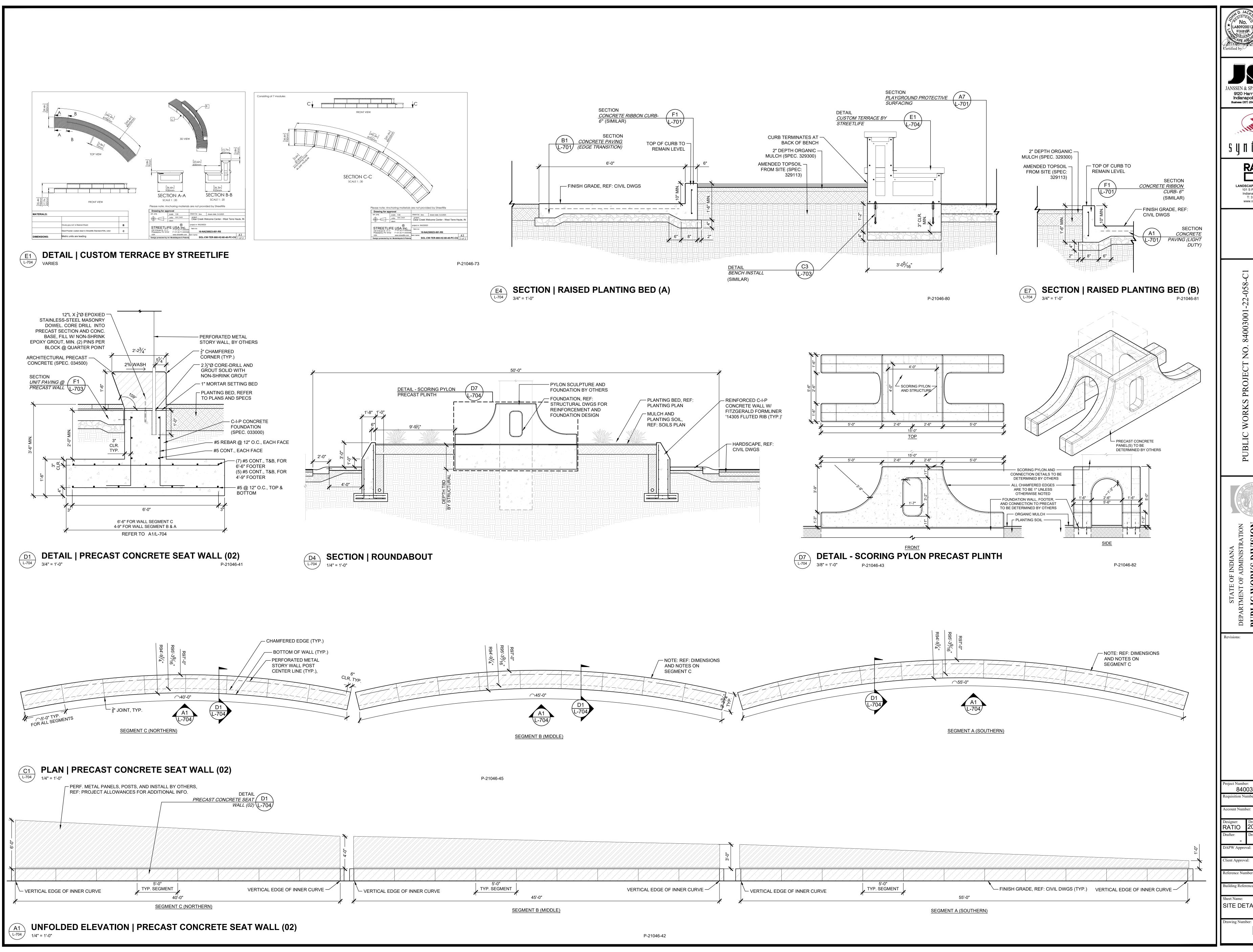


**RATIO** LANDSCAPE ARCHITECTURE 101 S Pennsylvania St. T: 317.633.4040

www.ratiodesign.com

WORKS DIVISION

REST AREA Designer: Drawing Date: 2023/02/23



9120 Harrison Park Court Indianapolis, Indiana 46216 Business (317) 254-9686 Fax (317) 259-8262



**RATIO** LANDSCAPE ARCHITECTURE 101 S Pennsylvania St.

Indianapolis, IN 46204 T: 317.633.4040 www.ratiodesign.com



ENT OF ADMINISTRATION

WORKS DIVISION DEPARTME PUBLIC

84003001-22-058-C

Designer: Drawing Date: 2023/02/23

Building Reference:

SITE DETAILS



PERSPECTIVE | SHELTER - ILLUSTRATIVE MODEL

P-21046-63

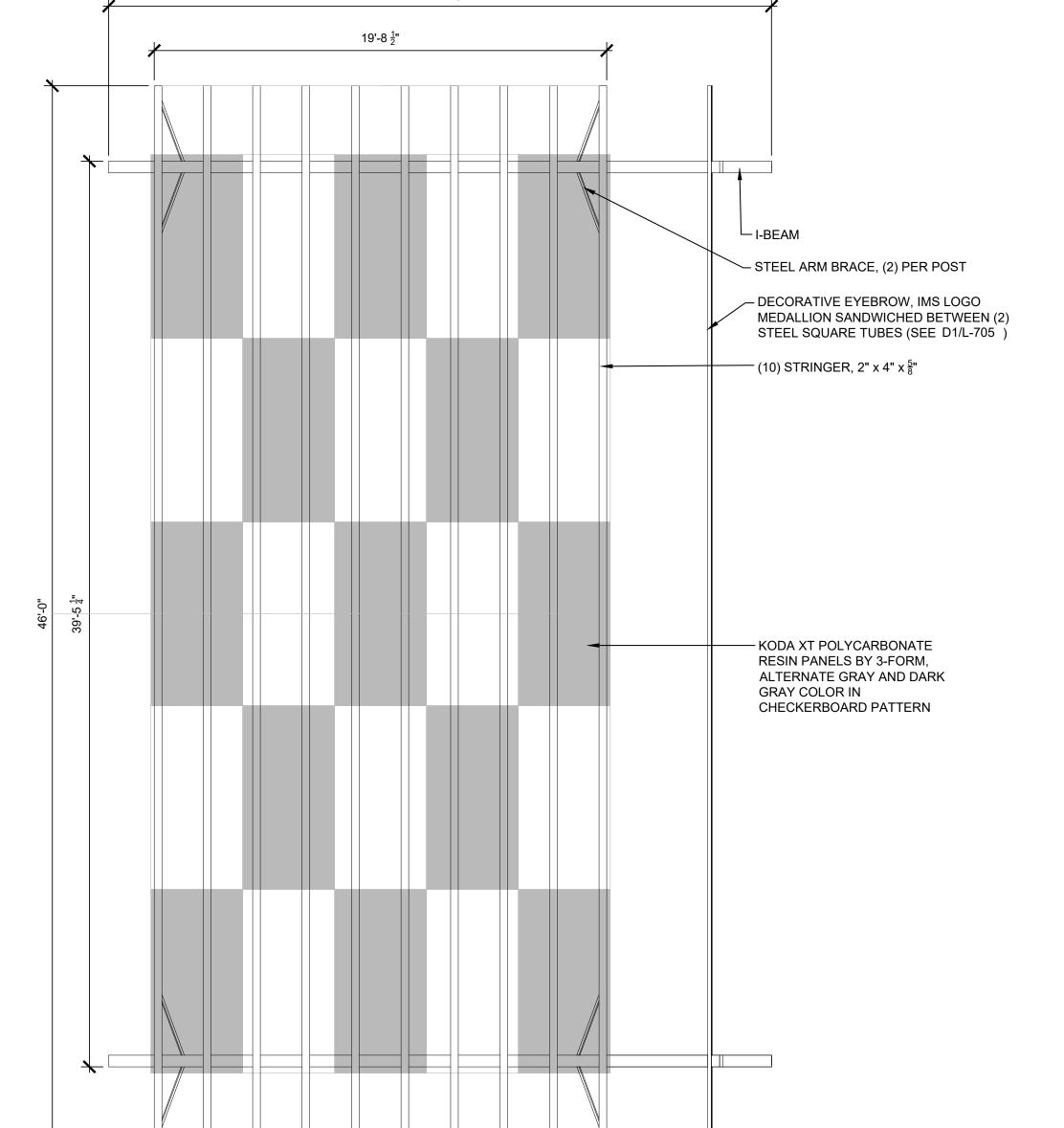
P-21046-64

P-21046-66

EQ. (4) LASER CUT STEEL MEDALLION, SIMPLIFIED IMS WING & WHEEL LOGO WITH NO FLAGS (SEE ABOVE), APPROX. 1'-6"W x 7"H - STEEL BRACES (SEE BELOW) POST, FLAT-SIDED OVAL STEEL TUBE, 8" MAJOR AXIS x 5.77" MINOR AXIS x 1" THICK PRECAST SEAT WALL, REF: 36'-3³⁄₄" 40'-6"

D1 ELEVATION | SHELTER - FRONT
1/4" = 1'-0"

F1 ELEVATION | SHELTER - SIDE 1/4" = 1'-0"



STRUCTURE W/ PANELS NOTE: SEAT WALL BELOW SHELTER NOT SHOWN, SEE E2/L-703

#### SHEET NOTES FOR STRUCTURE 1.01 GENERAL NOTES

- A. Details on this sheet and corresponding Structural details sheets S1-1 and S1-2 are provided for design intent only.
- B. Contractor to follow the below requirements for Delegated Design Submittals. In addition, to the below requirements contractor shall adhere to INDOT standard specifications section 711 Steel Structures, except unit prices sections and measurement and payment section are not required since the entire project is being bid lump sum.

#### 1.02 SUBMITTALS

- A. Submit a minimum of two (2) sets of submittal drawings and (2) sets of structural calculations signed and sealed by a Professional Engineer licensed in the state of Indiana.
- B. PRODUCT DESIGN REQUIREMENTS:
- The structure shall meet the following design requirements:
- a. Building Code: 2014 Indiana Building Code
- b. Ground Snow Load: 20 p.s.f.
- c. Live Load: 20 p.s.f.
- d. Wind Speed: 90 m.p.h. Exp "C"
- e. Seismic Design Category: D

#### C. SUBMITTAL REQUIREMENTS

- Calculations:
- a. Design according to the requirements of the national, state or local building codes.
- b. Calculations shall include all member design for each different member type.
- c. Connection design for each different connection that will determine the design of the bolts, welds, plate thickness and anchorage to the foundation.
- d. Foundation design shall be for the loads applied, not a generic foundation design, while taking into account all soils information.
- 2. Submittal Drawings:
- a. Anchor bolt layout with all appropriate dimensions for installation.
- b. Site specific foundation design.
- c. Isometric as well as elevation and plan views of the farming members along with the member sizes and locations indicated on the drawings.
- d. Connection details for every connection on the frame.
- e. Roof panel connections and trim installation details.
- All accessories on the structure shall have an installation detail as well as connection details.


#### 1.03 QUALITY ASSURANCE


#### A. FABRICATOR QUALIFICATIONS

- The fabricator shall have a minimum of 15 years in steel shelter fabrication.
- Full Time on Staff Quality Assurance Manager.
- All welders must be AWS certified for welding steel structures.
- Membership in the American Welding Society (AWS).
- Membership in the American Institute of Steel Construction (AISC).
- Full Time on Staff Licensed Engineer.
- Published Quality Control System manual.
- Quality Control System must pass an annual audit by a Third Part Agency.
- ISO 9001 certification for Powder Coating System.

#### 1.04 FABRICATOR WARRANTY

- A. Shelter shall have a 10-year limited warranty on the steel framing members.
- B. Shelter shall have a 10-year limited warranty on the powder-coated elements.













WORKS DIVISION DEPARTMED PUBLIC

84003001-22-058-C

Designer: Drawing Date: 2023/02/23

DAPW Approval:

Building Reference:

SITE DETAILS

L-705


A1 PLAN | SHELTER
1/4" = 1'-0"

JANSSEN & SPAANS ENGINEERING 9120 Harrison Park Court Indianapolis, Indiana 46216 Business (317) 254-9686 Fax (317) 259-8262





www.ratiodesign.com



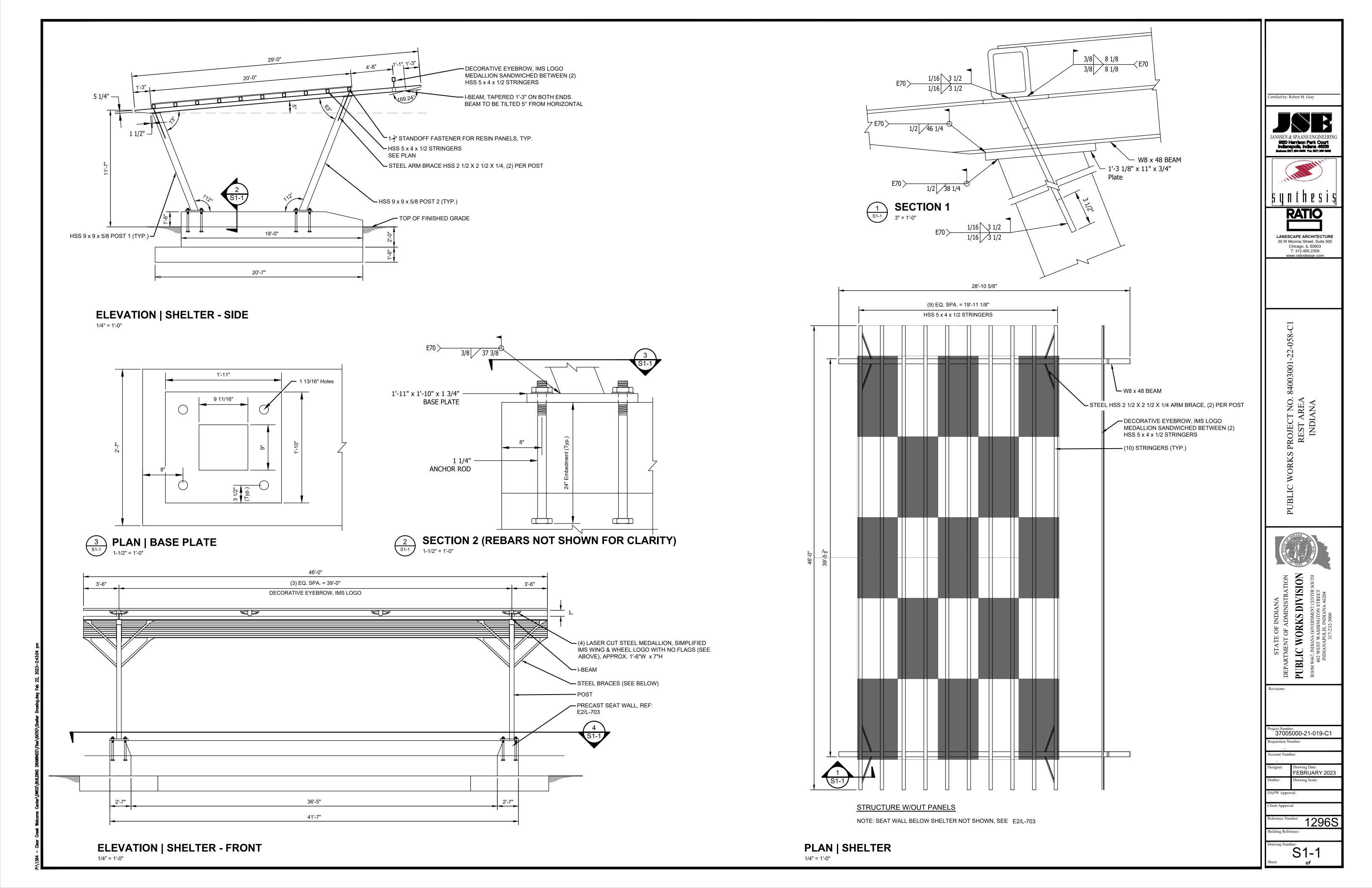
STATE OF INDIANA
DEPARTMENT OF ADMINISTRATION
PUBLIC WORKS DIVISION

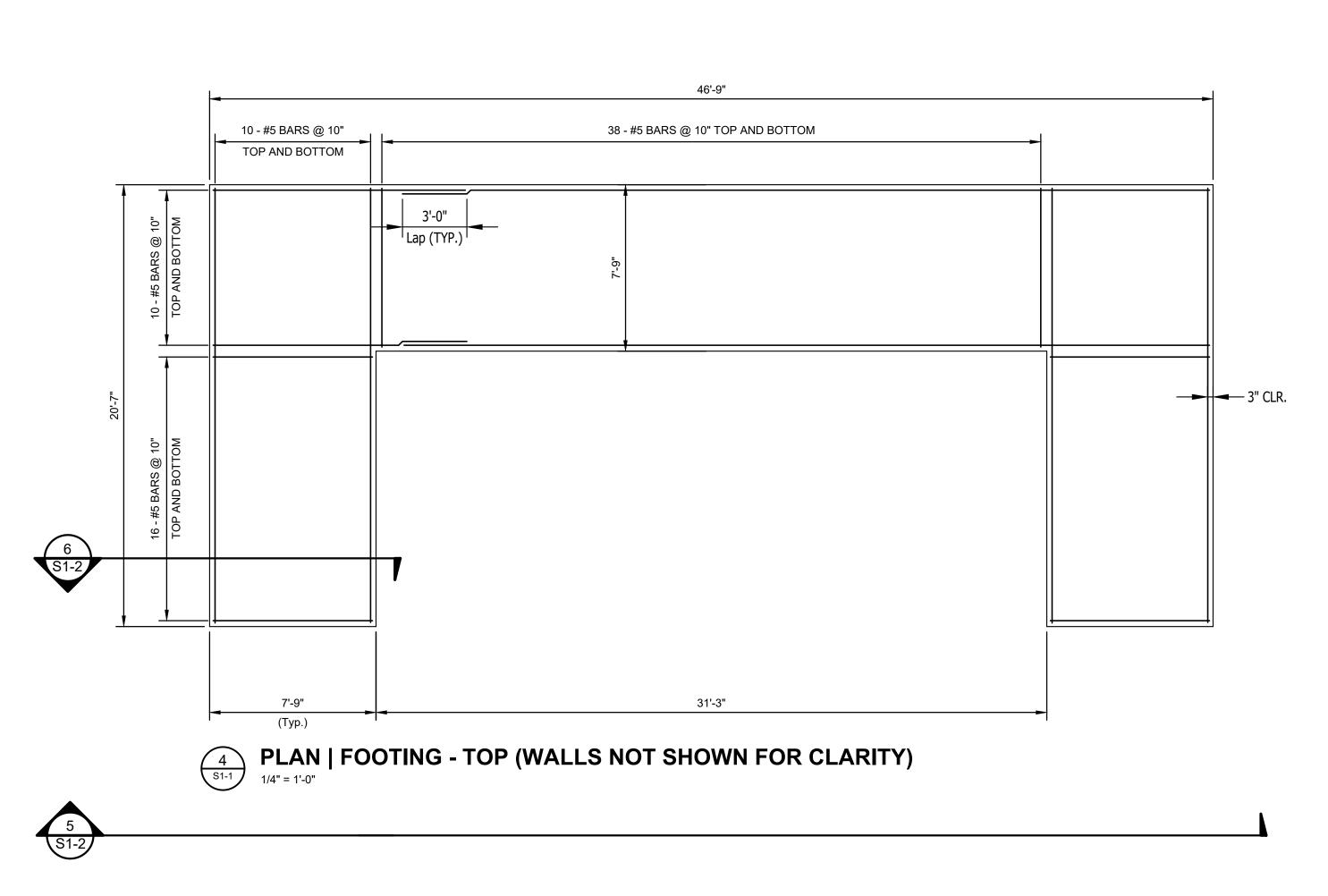
84003001-22-058-C1

Designer: Drawing Date: 2023/02/23 DAPW Approval:

ference Number: Building Reference:

SITE DETAILS



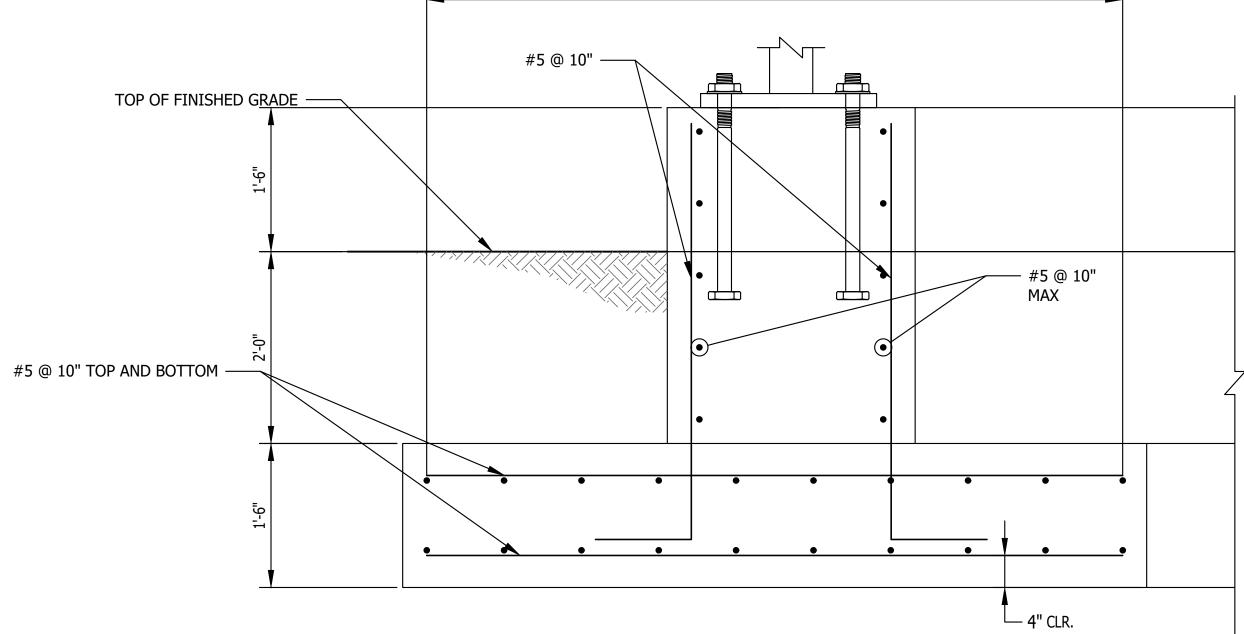


TOP OF FINISHED GRADE

2'-7" Typ.

5 S1-2 ELEVATION | FOOTING - FRONT


(Typ.)



10 - #5 TOP AND BOTTOM

6 SECTION 6
| SI-2 | 1" = 1'-0"

Certified by: Robert M. Gray





LANDSCAPE ARCHITECTURE
30 W Monroe Street, Suite 500
Chicago, IL 60603
T: 312.465.2359
www.ratiodesign.com

RKS PROJECT NO. 84003001-22-058-C1
REST AREA
INDIANA

O TYPE

STATE OF INDIANA
DEPARTMENT OF ADMINISTRATION
PUBLIC WORKS DIVISION
ROOM W467, INDIANA GOVERNMENT CENTER SOUTH
402 WEST WASHINGTON STREET
INDIANAPOLIS, INDIANA 46204
317-232-3000

Revisions:

Project Number: 37005000-21-019-C1

Requisition Number:

Account Number:

rafter:

Drawing Date:
FEBRUARY 2023

Drawing Scale:

APW Approval:

rence Number: 1296

ng Number:

S 1-2
of